

Part 2

No. 52

26 December 2018

Laws and Regulations

Volume 150

Summary

Table of Contents Coming into force of Acts Regulations and other Acts Draft Regulations Index

Legal deposit – 1st Quarter 1968 Bibliothèque nationale du Québec © Éditeur officiel du Québec, 2018

All rights reserved in all countries. No part of this publication may be translated, used or reproduced for commercial purposes by any means, whether electronic or mechanical, including micro-reproduction, without the written authorization of the Québec Official Publisher.

NOTICE TO USERS

The Gazette officielle du Québec is the means by which the Québec Government makes its decisions official. It is published in two separate editions under the authority of the Act respecting the Centre de services partagés du Québec (chapter C-8.1.1) and the Regulation respecting the Gazette officielle du Québec (chapter C-8.1.1, r. 1). Partie 1, entitled "Avis juridiques", is published at least every Saturday. If a Saturday is a legal holiday, the Official Publisher is authorized to publish it on the preceding day or on the following Monday Partie 2, entitled "Lois et règlements", and the English edition, Part 2 "Laws and Regulations", are published at least every Wednesday. If a Wednesday is a legal holiday, the Official Publisher is authorized to publish them on the preceding day or on the Thursday following such holiday.

Part 2 – LAWS AND REGULATIONS

Internet

The *Gazette officielle du Québec* Part 2 is available at noon each Wednesday at the following address:

www.publicationsduquebec.gouv.qc.ca

The Gazette officielle du Québec published on the Internet is available to all free of charge.

Contents

Part 2 contains:

- (1) Acts assented to;
- (2) proclamations and Orders in Council for the coming into force of Acts:
- (3) regulations and other statutory instruments whose publication in the *Gazette officielle du Québec* is required by law or by the Government;
- (4) Orders in Council, decisions of the Conseil du trésor and minister's orders whose publication is required by law or by the Government;
- (5) regulations made by courts of justice and quasi-judicial tribunals:
- (6) drafts of the texts referred to in paragraphs 3 and 5 whose publication in the *Gazette officielle du Québec* is required by law before they are made, adopted or issued by the competent authority or before they are approved by the Government, a minister, a group of ministers or a government body; and
- (7) any other document whose publication is required by the Government.

Rates*

1. Annual subscription:

Partie 1 "Avis juridiques": \$508
Partie 2 "Lois et règlements": \$696
Part 2 "Laws and Regulations": \$696

- 2. Acquisition of a printed issue of the *Gazette officielle du Québec*: \$10.88 per copy.
- 3. Publication of a notice in Partie 1: \$1.75 per agate line.
- 4. Publication of a notice in Part 2: \$1.16 per agate line. A minimum rate of \$254 is applied, however, in the case of a publication of fewer than 220 agate lines.
- * Taxes not included.

General conditions

The Division of the Gazette officielle du Québec must receive manuscripts, at the latest, by 11:00 a.m. on the Monday preceding the week of publication. Requests received after that time will appear in the following edition. All requests must be accompanied by a signed manuscript. In addition, the electronic version of each notice to be published must be provided by e-mail, to the following address: gazette.officielle@cspq.gouv.qc.ca

For information concerning the publication of notices, please call:

Gazette officielle du Québec 1000, route de l'Église, bureau 500 Québec (Québec) G1V 3V9 Telephone: 418 644-7794 Fax: 418 644-7813

Internet: gazette.officielle@cspq.gouv.qc.ca

Subscriptions

For a subscription to the paper version of the *Gazette* officielle du Québec, please contact the customer service.

Les Publications du Québec

Customer service – Subscriptions 1000, route de l'Église, bureau 500 Québec (Québec) GIV 3V9 Telephone: 418 643-5150 Toll free: 1 800 463-2100

Fax: 418 643-6177 Toll free: 1 800 561-3479

All claims must be reported to us within 20 days of the shipping date.

	Table of Contents	Page
Coming i	into force of Acts	
1418-2018	Implementation of recommendations of the pension committee of certain public sector pension plans and amending various legislative provisions, An Act respecting the — Coming into force of certain provisions of the Act	5329
1435-2018	Youth Protection Act and other provisions, An Act to amend the — Coming into force of certain provisions of the Act.	5329
Regulatio	ons and other Acts	
1419-2018	de la Sûreté du Québec (Amend.)	5331
1420-2018 1432-2018	Partition and assignment of benefits accrued under the Pension Plan of Elected Municipal Officers (Amend.). Terms and conditions for the sale of medications (Amend.)	5333 5335
Draft Re	gulations	
	on and development of wildlife, An Act respecting the — Scale of fees and duties related opment of wildlife	5337
Environmei	nt Quality Act — Sand pits and quarries – Replacement — Clean air — Burial lated soils — Contaminated soil storage and contaminated soil transfer stations	5337

Coming into force of Acts

Gouvernement du Québec

O.C. 1418-2018, 12 December 2018

An Act respecting the implementation of recommendations of the pension committee of certain public sector pension plans and amending various legislative provisions (2018, chapter 4)

— Coming into force of certain provisions of the Act

COMING INTO FORCE of certain provisions of the Act respecting the implementation of recommendations of the pension committee of certain public sector pension plans and amending various legislative provisions

WHEREAS the Act respecting the implementation of recommendations of the pension committee of certain public sector pension plans and amending various legislative provisions (2018, chapter 4) was assented to on 21 March 2018;

WHEREAS, under section 82 of the Act, the Act came into force on 21 March 2018, except, in particular, sections 3, 4, 11, 13, 17, 18, 22, 25 and 27, paragraphs 4 and 5 of section 29, sections 33 to 36, 39 to 42, 57 and 66, paragraphs 4 and 5 of section 68 and sections 70 and 73 to 75, which come into force on the date or dates to be set by the Government;

WHEREAS it is expedient to set the date of coming into force of those sections;

IT IS ORDERED, therefore, on the recommendation of the Minister responsible for Government Administration and Chair of the Conseil du trésor:

THAT 1 January 2019 be set as the date of coming into force of sections 3, 4, 11, 13, 17, 18, 22, 25 and 27, paragraphs 4 and 5 of section 29, sections 33 to 36, 39 to 42, 57 and 66, paragraphs 4 and 5 of section 68 and sections 70 and 73 to 75 of the Act respecting the implementation of recommendations of the pension committee of certain public sector pension plans and amending various legislative provisions (2018, chapter 4).

YVES OUELLET, Clerk of the Conseil exécutif

•

103778

Gouvernement du Québec

O.C. 1435-2018, 12 December 2018

An Act to amend the Youth Protection Act and other provisions (2017, chapter 18)

COMING INTO FORCE of certain provisions of the Act to amend the Youth Protection Act and other provisions

WHEREAS the Act to amend the Youth Protection Act and other provisions (2017, chapter 18) was assented to on 5 October 2017;

WHEREAS, under paragraph 1 of section 119 of the Act, the provisions of the Act came into force on 5 October 2017, except paragraph 1, to the extent that it enacts subparagraph c.2 of the first paragraph of section 1 of the Youth Protection Act (chapter P-34.1), and paragraphs 2 to 4 of section 1, sections 2 to 8, 14 to 20, 22, 24, 25 to 31, 33 to 39, 41 to 46, 51, 68 to 70, 88, 94 to 96, 98 to 100 and 103 to 117, which come into force on the date or dates to be set by the Government;

WHEREAS, under paragraph 2 of section 119 of the Act, sections 62 and 63 of the Act came into force on 1 January 2018;

WHEREAS sections 39 and 114 of the Act came into force on 15 May 2018 under Order in Council 496-2018 dated 11 April 2018;

WHEREAS it is expedient to set 28 January 2019 as the date of coming into force of paragraph 1, to the extent that it enacts subparagraph *c*.2 of the first paragraph of section 1 of the Youth Protection Act, and paragraphs 2 to 4 of section 1, sections 2 to 8, 14 to 20, 22, 24, 25 to 31, 33 to 38, 41 to 46, 51, 68 to 70, 88, 94 to 96, 98 to 100, 103 to 113 and 115 to 117 of the Act to amend the Youth Protection Act and other provisions;

IT IS ORDERED, therefore, on the recommendation of the Minister of Health and Social Services and the Minister for Health and Social Services:

THAT 28 January 2019 be set as the date of coming into force of paragraph 1, to the extent that it enacts subparagraph *c*.2 of the first paragraph of section 1 of the Youth Protection Act (chapter P-34.1), and paragraphs 2 to 4 of section 1, sections 2 to 8, 14 to 20, 22, 24, 25 to 31, 33 to 38, 41 to 46, 51, 68 to 70, 88, 94 to 96, 98 to 100, 103 to 113 and 115 to 117 of the Act to amend the Youth Protection Act and other provisions (2017, chapter 18).

YVES OUELLET, Clerk of the Conseil exécutif

103779

Regulations and other Acts

Gouvernement du Québec

O.C. 1419-2018, 12 December 2018

An Act respecting the Government and Public Employees Retirement Plan (chapter R-10)

Sûreté du Québec

—Partition and assignment of benefits accrued under the Régime de retraite des membres

-Amendment

Regulation to amend the Regulation respecting the partition and assignment of benefits accrued under the Régime de retraite des membres de la Sûreté du Québec

WHEREAS, in accordance with section 52 of the Act to amend various legislation for the purposes of partition and assignment between spouses of benefits accrued under a pension plan, the Government made the Regulation respecting the partition and assignment of benefits accrued under the Régime de retraite des membres de la Sûreté du Québec (chapter R-10, r. 9);

WHEREAS, under the first paragraph of section 74 of the Act respecting the implementation of recommendations of the pension committee of certain public sector pension plans and amending various legislative provisions (2018, chapter 4), the Government may, despite any provision to the contrary, by regulation, include the special measures provided for in Chapter VII.1 of Title I of the Act respecting the Government and Public Employees Retirement Plan and the regulation made under that Act, in the pension plan of the Sûreté du Québec (C.T. 181151 dated 18 August 1992) for the purposes of the partition and assignment of benefits between spouses referred to in section 122.1.1 of that Act;

WHEREAS, under the first paragraph of section 74 of the Act respecting the implementation of recommendations of the pension committee of certain public sector pension plans and amending various legislative provisions, the Government may, by regulation, include the special measures provided for in section 75 of that Act in the pension plan of the Sûreté du Québec (C.T. 181151 dated 18 August 1992);

WHEREAS, under the second paragraph of section 74 of that Act, the Government may also include special provisions in that regulation concerning the establishment

and assessment of benefits accrued under the Régime de retraite des membres de la Sûreté du Québec and criteria allowing persons to be considered spouses entitled to partition and assignment of the benefits concerned;

WHEREAS, in accordance with sections 10 and 11 of the Regulations Act (chapter R-18.1), a draft Regulation to amend the Regulation respecting the partition and assignment of benefits accrued under the Régime de retraite des membres de la Sûreté du Québec was published in Part 2 of the *Gazette officielle du Québec* of 20 June 2018 with a notice that it could be made by the Government on the expiry of 45 days following that publication;

WHEREAS it is expedient to make the Regulation without amendment;

IT IS ORDERED, therefore, on the recommendation of the Minister responsible for Government Administration and Chair of the Conseil du trésor:

THAT the Regulation to amend the Regulation respecting the partition and assignment of benefits accrued under the Régime de retraite des membres de la Sûreté du Québec be made.

YVES OUELLET, Clerk of the Conseil exécutif

Regulation to amend the Regulation respecting the partition and assignment of benefits accrued under the Régime de retraite des membres de la Sûreté du Québec

An Act respecting the Government and Public Employees Retirement Plan (chapter R-10; 1990, chapter 5, s. 52; 2018, chapter 4, ss. 74)

- **1.** Section 1 of the Regulation respecting the partition and assignment of benefits accrued under the Régime de retraite des membres de la Sûreté du Québec (chapter R-10, r. 9) is amended:
- (1) by replacing subparagraph 2 of the first paragraph with the following:
- "(2) in the case of married spouses, a marriage certificate and, where applicable, the date on which the spouses resumed living together;";

- (2) by inserting, after subparagraph 2 of the first paragraph, the following subparagraph:
- "(2.1) in the case of spouses in a civil union, a certificate of civil union;";
- (3) by adding, at the end of the second paragraph, "in accordance with section 4 of the Act respecting Retraite Québec (chapter R-26.3)".
- **2.** The Regulation is amended by inserting, after section 1, the following:
- "1.1. Where a member or former member and a person of the opposite or same sex whom the member or former member publicly represents as his spouse have ceased living together and neither was married or in a civil union on the date on which they ceased living together, and provided that the spouse had been living in a conjugal relationship with the member or former member for a period of not less than one year immediately prior to the date on which they ceased living together or during the year preceding that date, and one of the following situations occurred:
 - (1) a child was born or is to be born of their union,
 - (2) they adopted a child together, or
 - (3) one of them adopted the child of the other,

the spouses may, in accordance with section 122.1.1 of the Act respecting the Government and Public Employees Retirement Plan (chapter R-10), agree within 12 months of the date on which they ceased living together to the partition of the benefits accrued by the member or the former member under the Régime de retraite des membres de la Sûreté du Québec; such an agreement may not, however, confer on the spouse more than 50% of the value of such benefits.

For that purpose, the member or former member and the spouse are entitled to obtain, upon application made to Retraite Québec, a statement setting out the value of the benefits accrued by the member or former member under the plan, established as at the date on which they ceased living together. Any application for a statement must be signed by the member or the former member and his spouse. The application must contain the following information and be accompanied with the following documents:

(1) the name, address, Social Insurance Number and date of birth of the member or former member and of his spouse;

- (2) an attestation by the member or former member and his spouse that neither was married or in a civil union on the date on which they ceased living together and, where applicable, the date of the divorce or the dissolution of the civil union and the documents attesting thereto, unless those documents have already been sent to Retraite Québec;
- (3) an attestation by the member or former member and his spouse of the dates on which they began and ceased living together and, where applicable, proof that they lived in a conjugal relationship. Furthermore, if the spouses lived in a conjugal relationship for less than one year preceding the date on which they ceased living together, they must also attest that one of the situations referred to in subparagraphs 1 to 3 of the first paragraph occurred and, where applicable, provide proof thereof;
- (4) the information that must be provided by the employer in his annual report, in accordance with the provisions of the Régime de retraite des membres de la Sûreté du Québec, for the year during which the assessment is determined up to the date set for that assessment, as well as for the previous year; that information must be certified by an authorized representative of the employer.

Any application made under this section is also valid for the ancillary benefits provided for in Chapter V of the Régime de retraite des membres de la Sûreté du Québec, that are administered by the Association des policières et policiers provinciaux du Québec.".

3. Section 2 is amended by adding, at the beginning of subparagraph 3 of the first paragraph, "in the case of married spouses or spouses in a civil union,".

4. Section 15 is amended:

- (1) by adding, at the end of paragraph 1, ", unless the judgment has already been sent to Retraite Québec";
 - (2) by inserting, after paragraph 3, the following:
- "(3.1) in the case of spouses referred to in the first paragraph of section 1.1, the agreement between the spouses concerning partition of the benefits accrued by the member or former member under the Régime de retraite des membres de la Sûreté du Québec, signed before a notary or attorney, or a sworn declaration signed by both spouses within 12 months following the date on which they ceased living together,".
- **5.** Section 27 is amended by adding, at the beginning of paragraph 2, "in the case of married spouses or spouses in a civil union,".

- **6.** The Regulation is amended by replacing the title of Division VI with "MISCELLANEOUS AND TRANSITIONAL PROVISIONS".
- **7.** The Regulation is amended by inserting, after section 33, the following:
- "33.1. Notwithstanding the fact that under section 1.1, spouses to which that section applies may agree, within 12 months following the date on which they ceased living together, to the partition of the benefits accrued by the member or former member under the Régime de retraite des membres de la Sûreté du Québec, such persons who ceased living together after 31 August 1990 but before (insert the date of coming into force of this Regulation), may agree, in accordance with section 75 of the Act respecting the implementation of recommendations of the pension committee of certain public sector pension plans and amending various legislative provisions (2018, chapter 4), to such partition not later than 12 months following the latter date."
- **8.** This Regulation comes into force on 10 January 2019.

103777

Gouvernement du Québec

O.C. 1420-2018, 12 December 2018

An Act respecting the Pension Plan of Elected Municipal Officers (chapter R-9.3)

Pension Plan of Elected Municipal Officers —Partition and assignment of benefits accrued

—Amendment

Regulation to amend the Regulation respecting the partition and assignment of benefits accrued under the Pension Plan of Elected Municipal Officers

WHEREAS, under subparagraph 4.1 of the first paragraph of section 75 of the Act respecting the Pension Plan of Elected Municipal Officers (chapter R-9.3), the Government may, by regulation, determine the terms and conditions of the applications required under Chapter VI.1 of the Act;

WHEREAS, under subparagraph 4.2 of the first paragraph of section 75 of the Act, amended by paragraph 1 of section 18 of the Act respecting the implementation of recommendations of the pension committee of certain public sector pension plans and amending various legis-

lative provisions (2018, chapter 4), the Government may, by regulation, determine, for the purposes of sections 63.1 and 63.1.1 of the Act respecting the Pension Plan of Elected Municipal Officers, the information which must be contained in the statement setting out the value of the benefits accrued by the member or former member of the council;

WHEREAS, under subparagraph 4.2.1 of the first paragraph of section 75 of the Act respecting the Pension Plan of Elected Municipal Officers, enacted by paragraph 2 of section 18 of the Act respecting the implementation of recommendations of the pension committee of certain public sector pension plans and amending various legislative provisions, the Government may, by regulation, determine, for the purposes of section 63.1.1 of the Act respecting the Pension Plan of Elected Municipal Officers, the conditions and terms according to which the spouses may agree to partition the benefits accrued by the member or former member of the council under the plan;

WHEREAS, under subparagraph 4.3 of the first paragraph of section 75 of the Act respecting the Pension Plan of Elected Municipal Officers, the Government may, by regulation, fix, for the purposes of section 63.2 of the Act, the rules which apply to the establishment of the benefits accrued under the plan, which may differ from the rules otherwise applicable under the Act, and determine, for the purposes of section 63.2 of the Act, the actuarial rules, assumptions and methods which apply to the assessment of accrued benefits and which may vary according to the nature of the benefits;

WHEREAS, under subparagraph 4.5 of the first paragraph of section 75 of the Act, the Government may, by regulation, determine, for the purposes of section 63.5 of the Act, the actuarial rules, assumptions and methods for reducing any sum payable under the plan, which may vary according to the nature of the benefit from which such sum is derived:

WHEREAS the Government made the Regulation respecting the partition and assignment of benefits accrued under the Pension Plan of Elected Municipal Officers (chapter R-9.3, r. 2);

WHEREAS, in accordance with sections 10 and 11 of the Regulations Act (chapter R-18.1), a draft Regulation to amend the Regulation respecting the partition and assignment of benefits accrued under the Pension Plan of Elected Municipal Officers was published in Part 2 of the *Gazette officielle du Québec* of 20 June 2018 with a notice that it could be made by the Government on the expiry of 45 days following that publication;

WHEREAS it is expedient to make the Regulation without amendment:

IT IS ORDERED, therefore, on the recommendation of the Minister of Municipal Affairs and Housing:

THAT the Regulation to amend the Regulation respecting the partition and assignment of benefits accrued under the Pension Plan of Elected Municipal Officers, attached to this Order in Council, be made.

YVES OUELLET, Clerk of the Conseil exécutif

Regulation to amend the Regulation respecting the partition and assignment of benefits accrued under the Pension Plan of Elected Municipal Officers

An Act respecting the Pension Plan of Elected Municipal Officers (chapter R-9.3, s. 75, 1st par., subpars. 4.1 to 4.5; 2018, chapter 4, s. 18)

- **1.** Section 1 of the Regulation respecting the partition and assignment of benefits accrued under the Pension Plan of Elected Municipal Officers (chapter R-9.3, r. 2) is amended:
- (1) by adding, at the beginning of subparagraph 2 of the first paragraph, "in the case of married spouses,";
- (2) by inserting, after subparagraph 2 of the first paragraph, the following subparagraph:
- "(2.1) in the case of spouses in a civil union, a certificate of civil union;";
- (3) by replacing subparagraph 3 of the first paragraph with the following:
- "(3) written confirmation from a certified mediator to the effect that he or she has received a mandate within the context of family mediation or written confirmation from a notary to the effect that the spouses in a civil union have undertaken a joint procedure for the dissolution of their civil union or, as the case may be, the joint declaration dissolving the civil union and the notarized transaction contract, or a copy of the application for separation from bed and board, divorce, annulment of marriage or civil union, dissolution of civil union or payment of a compensatory allowance or, where applicable, a copy of the judgment disposing of such an application,";

- 4° by adding, at the end of the second paragraph, "in accordance with section 4 of the Act respecting Retraite Québec (chapter R-26.3)".
- **2.** The Regulation is amended by inserting, after section 1, the following:
- **"1.1.** Any application for a statement referred to in section 63.1.1 of the Act must be signed by the council member or former council member and his spouse. The application must contain the following information and be accompanied with the following documents:
- (1) the name, address, Social Insurance Number and date of birth of the council member or former council member and of his spouse;
- (2) an attestation by the council member or former council member and his spouse that neither was married or in a civil union on the date on which they ceased living together and, where applicable, the date of the divorce or the dissolution of the civil union and the documents attesting thereto, unless those documents have already been sent to Retraite Québec;
- (3) an attestation by the council member or former council member and his spouse of the dates on which they began and ceased living together and, where applicable, proof that they were in a conjugal relationship. Furthermore, if the spouses lived in a conjugal relationship for at least one year but not more than three years preceding the date on which they ceased living together, they must also attest that a child was born or is to be born of their union and, where applicable, provide proof thereof;
- (4) the information that must be provided by the employer in his annual report, in accordance with section 188 of the Act respecting the Government and Public Employees Retirement Plan (chapter R-10), for the year during which the assessment is determined up to the date set for that assessment, as well as for the previous year; that information must be certified by an authorized representative of the employer."
- **3.** Section 2 is amended by replacing subparagraph 3 of the first paragraph with the following:
- "(3) in the case of married spouses or spouses in a civil union, the benefits accrued during the period of the marriage or civil union, as well as the value of those benefits;".
- **4.** Section 3 is amended by inserting "or civil union" in the second paragraph after "marriage".

5. Section 4 is amended by replacing "proportionately to the amounts paid in capital for their payment out of the total capital amount. Those years or parts of a year are deemed to be credited for the period of the marriage," with "as a ratio of the capital paid therefor to the total capital. The years or parts of a year are deemed to be credited for the period of the marriage or civil union,".

6. Section 5 is amended:

- (1) by replacing every occurrence of "comprised in the period of the marriage" with "included in the period of the marriage or civil union";
- (2) by inserting "or civil union" after every occurrence of "period of the marriage".
- **7.** Section 6 is amended by adding "or the civil union" at the end.
- **8.** Section 7 is amended by replacing, in the French version, the first occurrence of "méthode" in the second paragraph with "valeur".
- **9.** Section 8 is amended by inserting, after "marriage" in the second paragraph, "or civil union".
- **10.** Section 11 is amended:
 - (1) by replacing paragraph 1 with the following:
- "(1) the judgement of separation from bed and board, divorce, annulment of marriage or civil union, dissolution of civil union or the payment of a compensatory allowance unless the judgment has already been sent to Retraite Québec;";
- (2) by adding, at the end of paragraph 2, "or the joint declaration dissolving the civil union along with the notarized transaction contract";
 - (3) by inserting, after paragraph 3, the following:
- "(3.1) in the case of spouses referred to in the first paragraph of section 63.1.1 of the Act, the agreement between the spouses concerning partition of the benefits accrued by the council member or former council member under the Pension Plan of Elected Municipal Officers, signed before a notary or attorney, or a sworn declaration signed by both spouses within 12 months following the date on which they ceased living together;".
- **11.** This Regulation comes into force on 10 January 2019.

Gouvernement du Québec

O.C. 1432-2018, 12 December 2018

Pharmacy Act (chapter P-10)

Sale of medications

- —Terms and conditions
- —Amendment

Regulation to amend the Regulation respecting the terms and conditions for the sale of medications

WHEREAS, under section 37.1 of the Pharmacy Act (chapter P-10), the Office des professions du Québec, after consultation with the Institut national d'excellence en santé et en services sociaux, the Collège des médecins du Québec, the Ordre des médecins vétérinaires du Québec and the Ordre des pharmaciens du Québec, may, by regulation, establish categories of medications and determine, for each category, if need be, by whom and subject to what terms and conditions the medications may be sold;

WHEREAS, after carrying out the required consultations, the Office des professions du Québec made the Regulation to amend the Regulation respecting the terms and conditions for the sale of medications on 27 April 2018;

WHEREAS, in accordance with sections 10 and 11 of the Regulations Act (chapter R-18.1), a draft Regulation to amend the Regulation respecting the terms and conditions for the sale of medications was published in Part 2 of the *Gazette officielle du Québec* of 23 May 2018 with a notice that it could be submitted to the Government for approval on the expiry of 45 days following that publication;

WHEREAS, under section 13 of the Professional Code (chapter C-26), every regulation adopted by the Office under the Code or under an Act constituting a professional order must be submitted to the Government, which may approve it with or without amendment;

WHEREAS it is expedient to approve the Regulation without amendment;

IT IS ORDERED, therefore, on the recommendation of the Minister of Justice:

THAT the Regulation to amend the Regulation respecting the terms and conditions for the sale of medications, attached to this Order in Council, be approved.

YVES OUELLET, Clerk of the Conseil exécutif

Regulation to amend the Regulation respecting the terms and conditions for the sale of medications

Pharmacy Act (chapter P-10, s. 37.1)

1. The Regulation respecting the terms and conditions for the sale of medications (chapter P-10, r. 12) is amended by inserting the following substance and specification in Schedule I after "Homatropine and its salts":

"Hydroquinone" and "Dosage forms for topical use in concentrations greater than 2%".

2. Schedule II is amended by striking out the following substance and specification:

"HYDROQUINONE" and "Dosage forms for topical use in concentrations of 2% or more".

3. This Regulation comes into force on the fifteenth day following the date of its publication in the *Gazette officielle du Québec*.

103780

Draft Regulations

Draft Regulation

An Act respecting the conservation and development of wildlife (chapter C-61.1)

Scale of fees and duties related to the development of wildlife

— Amendment

Notice is hereby given, in accordance with sections 10 and 11 of the Regulations Act (chapter R-18.1), that the Regulation to amend the Regulation respecting the scale of fees and duties related to the development of wildlife, appearing below, may be made by the Minister of Forests, Wildlife and Parks on the expiry of 45 days following this publication.

The draft Regulation reduces the fees payable for the issue of sport fishing licences for species other than Atlantic salmon for residents under 65 (yearly) and licences for hunting small game for residents.

Study of the matter has shown that the reduction of those fees will have an impact on agents selling those licences. It will also result in a reduction of the financial burden for the clientele applying for the issue of those licences.

Further information may be obtained by contacting Gaétan Roy, Service des affaires législatives fauniques, Ministère des Forêts, de la Faune et des Parcs, 880, chemin Sainte-Foy, 2e étage, Québec (Québec) G1S 4X4; telephone: 418 521-3888, extension 7394; fax: 418 646-5179; email: gaetan.roy@mffp.gouv.qc.ca.

Any person wishing to comment on the draft Regulation is requested to submit written comments within the 45-day period to Julie Grignon, Associate Deputy Minister for Wildlife and Parks, Ministère des Forêts, de la Faune et des Parcs, 880, chemin Sainte-Foy, RC-120, Québec (Québec) G1S 4X4.

PIERRE DUFOUR, Minister of Forests, Wildlife and Parks

Regulation to amend the Regulation respecting the scale of fees and duties related to the development of wildlife

An Act respecting the conservation and development of wildlife

(chapter C-61.1, s. 163, 1st par., subpar. 4)

- **1.** The Regulation respecting the scale of fees and duties related to the development of wildlife (chapter C-61.1, r. 32) is amended in subparagraph b of paragraph 1 of section 4.1 by replacing "\$23.81" by "\$16.68".
- **2.** Section 7 of Schedule I is amended by replacing, with respect to residents, "\$19.44" by "\$16.07".
- **3.** This Regulation comes into force on the fifteenth day following the date of its publication in the *Gazette officielle du Québec*.

103775

Draft Regulation

Environment Quality Act (chapter Q-2)

Sand pits and quarries
—Replacement

Clean air Burial of contaminated soils Contaminated soil storage and contaminated soil transfer stations

-Amendment

Notice is hereby given, in accordance with sections 10 and 11 of the Regulations Act (chapter R-18.1), that the Regulation respecting sand pits and quarries, the Regulation to amend the Clean Air Regulation, the Regulation to amend the Regulation respecting the burial of contaminated soils and the Regulation to amend the Regulation respecting contaminated soil storage and contaminated soil transfer stations, appearing below, may be made by the Government on the expiry of 45 days following this publication.

The draft Regulation respecting sand pits and quarries replaces the Regulation respecting pits and quarries (chapter Q-2, r. 7) to implement part of the new authorization scheme of the Environment Quality Act (chapter Q-2). It also modernizes the regulatory framework of the industry of sand pits and quarries to make it more fair and predictable. The amendments consist mainly in reforming noise management, tightening requirements related to blasting activities, reviewing location standards, imposing financial guarantees more representative of the real amounts necessary to restore sites and updating provisions related to that restoration. The draft Regulation thus determines new operating conditions, in particular noise standards.

The requirements respecting the protection of wetlands and bodies of water are reviewed in compliance with the new provisions of the Environment Quality Act and the Regulation respecting the sustainable development of forests in the domain of the State (chapter A-18.1, r. 0.01), in particular by adding areas protected by a separation distance.

Also, the draft Regulation provides, under certain conditions, the possibility to use soils slightly contaminated to backfill a quarry.

The draft Regulation includes provisions so that operators of sand pits and quarries are required to change certain of their practices, entailing additional costs in certain cases. However, deadlines for complying in particular with the standards involving noise, blasting and financial guarantees will allow operators to adjust gradually.

Activities eligible for a declaration of compliance are also provided therein, in accordance with section 307 of the Act to amend the Environment Quality Act to modernize the environmental authorization scheme and to amend other legislative provisions, in particular to reform the governance of the Green Fund (2017, chapter 4), which was assented to on 23 March 2017.

The draft Regulation to amend the Clean Air Regulation adjusts certain provisions in connection with the replacement of the Regulation respecting pits and quarries.

The draft Regulation to amend the Regulation respecting the burial of contaminated soils and the Regulation to amend the Regulation respecting contaminated soil storage and contaminated soil transfer stations provide consequential amendments with the provisions of the draft Regulation respecting sand pits and quarries dealing with redevelopment and restoration.

Further information on the draft Regulations may be obtained by contacting Sandrine Messager, Direction des eaux usées, Direction générale des politiques de l'eau,

Ministère de l'Environnement et de la Lutte contre les changements climatiques, édifice Marie-Guyart, 8° étage, boîte 42, 675, boulevard René-Lévesque Est, Québec (Québec) G1R 5V7; telephone: 418 521-3885, extension 4070; fax: 418 644-2003; email: sandrine.messager@environnement.gouv.qc.ca.

Any person wishing to comment on the draft Regulations is requested to submit written comments within the 45-day period to Nancy Bernier, Director, Direction des eaux usées, Direction générale des politiques de l'eau, Ministère de l'Environnement et de la Lutte contre les changements climatiques, édifice Marie Guyart, 8º étage, boîte 42, 675, boulevard René-Lévesque Est, Québec (Québec) G1R 5V7; email: nancy.bernier@environnement.gouv.qc.ca.

MARIECHANTAL CHASSÉ, Minister of Environment and the Fight Against Climate Change

Regulation respecting sand pits and quarries

Environment Quality Act (chapter Q-2, ss. 20, 22, 23, 30, 31, 31.0.6, 31.0.7, 46, 70, 87, 95, 95.1, 95.9, 115.27 and 115.34)

CHAPTER I SCOPE AND DEFINITIONS

1. This Regulation applies to any pit or quarry operated for commercial or industrial purposes, to fulfil contractual obligations or for the construction, repair or maintenance of roads, dikes or dams.

A site where consolidated surface mineral substances are mined is considered to be a quarry.

A site where non-consolidated surface mineral substances are mined from a natural deposit is considered to be a sand pit.

Excavations and other work carried out to establish or enlarge the right-of-way or foundations of any construction or any playground, municipal park or parking and work that constitutes agricultural activities within the meaning of subparagraph 0.1 of the first paragraph of section 1 of the Act respecting the preservation of agricultural land and agricultural activities (chapter P-41.1) and work carried out for a purpose other than agricultural which, in accordance with the conditions provided for in a regulation made under section 80 of that Act, may be carried out without being authorized under that Act, are not considered to be the operation of a sand pit or quarry.

This Regulation does not apply to a sand pit located on lands in the domain of the State, operated for carrying out forest management work within the meaning of paragraph 1 of section 4 of the Sustainable Forest Development Act (chapter A-18.1) and governed by the Regulation respecting the sustainable development of forests in the domain of the State (chapter A-18.1, r. 0.01) in particular for the construction, improvement, repair, maintenance or closure of a public forest road, or to a quarry or sand pit operated on land intended to be flooded by reason of a hydraulic or hydro-electric project.

This Regulation applies in particular in a reserved area and in an agricultural zone established under the Act respecting the preservation of agricultural land and agricultural activities.

2. For the purposes of this Regulation, unless otherwise indicated by the context,

"Act" means the Environment Quality Act (chapter Q-2); (Loi)

"ambient noise" means the total noise present in a given situation, at a certain time, usually composed of noise emitted by several near and remote sources; (*bruit ambiant*)

"dwelling" means any construction intended to lodge persons and connected to individual or collective systems for the supply of drinking water and the treatment of waste water; (habitation)

"Minister" means the Minister responsible for the administration of the Environment Quality Act; (ministre)

"overburden" means any material covering the surface mineral substances of a quarry or sand pit and that is removed so that the substance may be mined, except topsoil within the meaning of subparagraph 16 of the first paragraph of section 0.1 of the Act respecting the preservation of agricultural land and agricultural activities (chapter P-41.1); (découverte)

"particles" means any substance that is finely divided, in liquid or solid form, in suspension in a gaseous environment, except water non-chemically bound; (particules)

"particular noise" means a component of the ambient noise that may be specifically identified and is associated with the quarry or sand pit; (bruit particulier)

"professional" means a professional within the meaning of section 1 of the Professional Code (chapter C-26); (professionnel)

"public institution" means any of the following institutions:

"correctional facility" means any facility used for the detention of persons and governed by the Act respecting the Québec correctional system (chapter S-40.1); (établissement *de détention*)

"educational institution" means any institution providing preschool, elementary or secondary education and governed by the Education Act (chapter I-13.3) or by the Education Act for Cree, Inuit and Naskapi Native Persons (chapter I-14), a private educational institution governed by the Act respecting private education (chapter E-9.1), an institution whose instructional program is the subject of an international agreement within the meaning of the Act respecting the Ministère des Relations internationales (chapter M-25.1.1), a general and vocational college, a university, a research institute, a superior school or an educational institution of which more than one-half of the operating expenditures are paid out of the appropriations voted by the National Assembly, and for the purposes of this Regulation, includes childcare centres and day care centres governed by the Educational Childcare Act (chapter S-4.1.1); (établissement *d'enseignement*)

"health and social services institution" means any health and social services institution governed by the Act respecting health services and social services (chapter S-4.2) or by the Act respecting health services and social services for Cree Native persons (chapter S-5). For the purposes of this Regulation, any other place where lodging services are provided for senior citizens or for any users entrusted by a public institution governed by any of the aforementioned Acts is also a health and social services institution; (établissement de santé et de services sociaux)

"tourist establishment" means an establishment which offers to the public restaurant services or sleeping accommodations, including the rental of camping spaces. (établissement *touristique*)

For the purposes of this Regulation, tourist information offices, museums, ski stations, holiday camps, outdoor recreation areas, public beaches, rest areas, golf courses, marinas and sites with guided tourist visits are deemed to be tourist establishments; (établissement *public*)

"public road" means a public highway within the meaning of section 4 of the Highway Safety Code (chapter C-24.2); (voie publique)

"reference noise level" means a particular noise emitted by the quarry or sand pit to which a corrective term has been added; (niveau acoustique d'évaluation)

"residual noise" means noise that lingers at a given place, in a given situation, when the particular noises of the quarry or sand pit is eliminated from the ambient noise; (bruit résiduel) "surface mineral substances" means one of the substances referred to in the definition of "surface mineral substances" provided for in section 1 of the Mining Act (chapter M-13.1), except for peat. (substance minérale de surface)

CHAPTER II

PRIOR AUTHORIZATION AND AMENDMENT

DIVISION I

SUBJECT ACTIVITIES

- **3.** The following activities are subject to prior authorization, under subparagraph 10 of the first paragraph of section 22 of the Act:
 - (1) establishing a quarry or sand pit;
- (2) undertaking a surface mineral substances treatment in a quarry or sand pit;
- (3) in a quarry or sand pit established before 17 August 1977,
- (a) enlarging the quarry or sand pit on land which did not belong, on that date, to the owner of that quarry or sand pit;
- (b) as part of redevelopment and restoration of the quarry or sand pit,
- i. backfilling the quarry with soils containing contaminants resulting from human activities in a concentration equal to or less than the limit values provided for in Schedule I to the Land Protection and Rehabilitation Regulation (chapter Q-2, r. 37);
- ii. revegetating excavated land of the quarry or sand pit with fertilizing waste substances;
 - iii. laying out a residual materials landfill;
- iv. laying out space or carrying out the construction of a structure or works.
- **4.** In addition to the cases provided for in subparagraphs 1 to 4 of the first paragraph of section 30 of the Act, the following changes are subject to a prior amendment authorization under subparagraph 5 of that paragraph:
- (1) enlarging a quarry or sand pit beyond an area or limits prescribed in the authorization;
- (2) changing the redevelopment and restoration plan of a quarry or sand pit.

5. The activities referred to in paragraphs 1 and 2 and in subparagraph a of paragraph 3 of section 3 and those referred to in paragraph 1 of section 4 also include, as applicable, the subsequent operation of the quarry or sand pit or the subsequent use of the treatment covered by the application.

DIVISION IICONTENT OF AN APPLICATION

- **6.** Every applicant for an authorization for an activity referred to in section 3 must submit to the Minister, in addition to the information and documents referred to in the first paragraph of section 23 of the Act and paragraph 2 of section 5 of the Regulation respecting certain transitional measures to carry out the Act to amend the Environment Quality Act to modernize the environmental authorization scheme and to amend other legislative provisions, in particular to reform the governance of the Green Fund (chapter Q-2, r. 32.1), amended by the Regulation made by Order in Council 1043-2018 dated 7 August 2018, the following information and documents:
- (1) the name and contact information of the applicant's representative, where applicable;
- (2) a copy of the title of ownership, lease or any other document giving right to the surface mineral substance in the quarry or sand pit;
- (3) in accordance with subparagraph 1 of the first paragraph of section 23 of the Act, relating to the location of the activity covered by the application,
- (a) the geographical coordinates and the limits of the site covered by the application and the applicable municipal zoning;
- (b) the environmental characteristics of the site affected by the activity, in particular in the case of a natural sector or if threatened or vulnerable plant or wildlife species, or species likely to be so designated, are present;
- (c) a scale plan of the site, within a radius of 600 m from the limits of the site covered by the application, indicating, where applicable, the location
- i. of buildings, structures, works, equipment and different areas of the quarry or sand pit and private access roads;
 - ii. of public roads;
- iii. of places of all kinds and their type including in particular dwellings and public establishments;

- iv. of withdrawal facilities for water for human consumption and the inner and intermediate protection zones for those facilities delimited in accordance with the Water Withdrawal and Protection Regulation (chapter Q-2, r. 35.2);
 - v. of wetlands and bodies of water and their designation;
- vi. of any land or territory protected under the Natural Heritage Conservation Act (chapter C-61.01), the Act respecting the conservation and development of wildlife (chapter C-61.1) or the Parks Act (chapter P-9);
- vii. of any habitat of a threatened or vulnerable wildlife species covered by the Regulation respecting threatened or vulnerable wildlife species and their habitats (chapter E-12.01, r. 2) and for which a chart is prepared under the Regulation respecting wildlife habitats (chapter C-61.1, r. 18) and any habitat of a threatened or vulnerable species covered by the Regulation respecting threatened or vulnerable plant species and their habitats (chapter E-12.01, r. 3);
- (4) in accordance with subparagraph 1 of the first paragraph of section 23 of the Act, relatively to the description of the activity covered by the application,
- (a) the nature of the activity and how it is to be conducted, in particular
- i. the nature of surface mineral substances to be extracted;
 - ii. the total area of the quarry or sand pit;
- iii. an estimate of the total quantity of topsoil and overburden to be stored, expressed in cubic metres and in metric tons;
- iv. the average and maximum depth of surface mineral substances to be extracted;
- v. the maximum quantities of surface mineral substances to be extracted and processed each year, expressed in cubic metres and metric tons;
 - vi. the maximum depth of the quarry or sand pit;
- vii. the piezometric level of the quarry or sand pit or, if no operations are to take place below the water table, an estimate of that surface level;
- viii. a cross section showing the topography of the land and the surface mineral substances to be extracted;

- (b) where applicable, a description of the processes, inputs, equipment, facilities and works that will be used;
- (c) the year of permanent cessation of the mining of surface mineral substances in the quarry or sand pit and, where redevelopment and restoration activities will be completed, the year of closure of the quarry or sand pit;
- (5) the location of effluents resulting from the activity covered by the application;
- (6) a plan for the rehabilitation or restoration of the quarry or sand pit in accordance with Chapter VIII and providing for the carrying out of one of the options provided for in section 42 and, in the case of a quarry located on the side of a hill, mountain, cliff or slope, a visual study to assess the integration of the quarry with the surrounding landscape;
- (7) where the activity involves an operation in the water table, a hydrogeological study signed by an engineer or geologist;
- (8) a predictive study of the maximum noise that will be emitted, prepared by a professional having the required qualifications in the field, where the planned site to establish a quarry or sand pit is located within a radius less than the following distances from a dwelling or public institution:
 - (a) 600 m in the case of a quarry;
 - (b) 150 m in the case of a sand pit;
- (9) where the applicant has used the services of professionals or other qualified persons to prepare the project or the authorization application, their names and contact information, a brief description of their mandate and a statement by them that the information and documents they have provided are complete and accurate;
- (10) a statement by the applicant that all the information and documents the applicant has provided are complete and accurate.

The applicant must attach to the application the fees payable under the Ministerial Order concerning the fees payable under the Environment Quality Act (chapter Q-2, r. 28) for processing the application.

In the case where one or more persons or municipalities wish to mine non-consolidated surface mineral substances in a quarry, the authorization application must be submitted by the owner of the land. The owner is considered to be the operator of the quarry for the purposes of this Regulation.

- **7.** Every applicant for an amendment of authorization for a change referred to in section 30 of the Act or in section 4 of this Regulation must submit to the Minister the information and documents provided for in paragraph 4 of section 5 of the Regulation respecting certain transitional measures to carry out the Act to amend the Environment Quality Act to modernize the environmental authorization scheme and to amend other legislative provisions, in particular to reform the governance of the Green Fund (chapter Q-2, r. 32.1), amended by the Regulation made by Order in Council 1043-2018 dated 7 August 2018 and, as the case may be, any information or document required under section 6 of this Regulation for one of the situations referred to therein and that is concerned by the amendment.
- **8.** The information and documents referred to in sections 6 and 7 are public, except information and documents concerning the location of threatened or vulnerable species, and confidential industrial and trade secrets identified in accordance with section 23.1 of the Act.

CHAPTER III

DECLARATION OF COMPLIANCE

DIVISION I

ELIGIBLE ACTIVITIES

- **9.** The establishment and enlargement of a sand pit, including its subsequent operation, are eligible for a declaration of compliance where the following conditions are met:
- (1) the sand pit is established or enlarged at more than 150 m from a dwelling or public institution;
 - (2) the total area of the sand pit does not exceed 10 ha;
- (3) the quantity of non-consolidated surface mineral substances extracted annually does not exceed 100,000 metric tons;
- (4) extracted non-consolidated surface mineral substances are not washed in the sand pit;
- (5) the maximum depth of the sand pit is above the water table.

In order for an activity referred to in the first paragraph to be eligible for a declaration of compliance, the declarant must also attach to the declaration made in accordance with section 11 the financial guarantee required under Chapter VII and the payment of the fees payable under the Ministerial Order concerning the fees payable under the Environment Quality Act (chapter Q-2, r. 28).

- **10.** The process of surface mineral substances in a quarry or sand pit is eligible for a declaration of compliance where the following conditions are met:
- (1) the surface mineral substances are not washed in the quarry or sand pit;
- (2) the quantity of surface mineral substances processed annually does not exceed 100,000 metric tons.

In order for the activity referred to in the first paragraph to be eligible for a declaration of compliance, the declarant must also attach to the declaration made in accordance with section 11 the payment of the fees payable under the Ministerial Order concerning the fees payable under the Environment Quality Act (chapter Q-2, r. 28).

DIVISION II

CONTENT OF THE DECLARATION

- **11.** Every declarant of an activity eligible for a declaration of compliance referred to in Division I must include the following information in the declaration:
 - (1) information identifying the declarant, namely,
- (a) the declarant's name and contact information, and, where applicable, those of the declarant's representative;
- (b) in the case of a declarant other than a natural person, the Québec business number (NEQ) assigned to the declarant under the Act respecting the legal publicity of enterprises (chapter P-44.1), where applicable, and that of the institution covered by the declaration;
- (2) where the declarant has used the services of professionals or other qualified persons to prepare the declaration, their names and contact information, a brief description of their mandate along with a declaration attesting that the information and documents provided are complete and accurate;
- (3) a description of the activity covered by the declaration of compliance, by indicating in particular every information to verify the compliance of the activity with the eligibility conditions provided for in Division I;
- (4) information on the location of the activity, namely, the coordinates of the site concerned, the boundaries within which the activity will be conducted and, where applicable, the municipal zoning that applies, and, where applicable, the presence of wetlands and bodies of water and their designation;
- (5) a declaration in which the declarant attests that the information and documents provided are complete and accurate.

The declarant must, at the same time that the declarant sends the declaration of compliance to the Minister, send a copy thereof to the municipality in the territory of which the activity will be conducted.

In the case where one or more persons or municipalities wish to mine non-consolidated surface mineral substances in a sand pit eligible for a declaration of compliance in accordance with section 9, the declaration must be made by the owner of the land. The owner is considered to be the operator of the sand pit for the purposes of this Regulation.

12. The declarant must, as soon as possible, notify the Minister and the municipality concerned of any change in the information provided in the declaration of compliance.

CHAPTER IV SITING STANDARDS

- **13.** It is prohibited to establish a quarry or sand pit in any of the following territories, as described in Schedule I:
 - (1) mont Saint-Bruno;
 - (2) mont St-Hilaire;
 - (3) mont Rougement;
 - (4) mont Saint-Grégoire;
 - (5) mont Yamaska;
 - (6) mont Brome;
 - (7) mont Shefford.

It is prohibited to enlarge a quarry or sand pit located in any of the territories listed in the first paragraph except if the land where the enlargement is planned belonged, on 17 August 1977, to the owner of the quarry or sand pit or to a person related to that owner within the meaning of section 4 of the Bankruptcy and Insolvency Act (R.S.C. 1985, c. B-3).

14. It is prohibited to establish a quarry or sand pit in the protection zones of a category 1 groundwater withdrawal or in the inner and intermediate protection zones of a category 1 surface water withdrawal within the meaning of the Water Withdrawal and Protection Regulation (chapter Q-2, r. 35.2).

It is prohibited to enlarge a quarry or sand pit in the protection zones referred to in the first paragraph except if the land where the enlargement is planned belonged on (insert the date of coming into force of this Regulation) to the owner of the quarry or sand pit.

15. A quarry or sand pit must be situated at a minimum distance of 30 m from a lake, a steady-flow watercourse, a riparian shrub swamp of one of those environments or a marsh and 100 m from an open peat bog situated south of the 50th parallel and 30 m from such a peat bog situated north of the 50th parallel.

The first paragraph does not prevent the operation of a quarry or sand pit established before 17 August 1977 within the distances prescribed in that paragraph if activities related to that operation were already carried out on (insert the date of coming into force of this Regulation). From that date, it is however prohibited to reduce the distance between the location of those activities and the environment concerned.

In the case referred to in the second paragraph, the operator of the quarry or sand pit must, not later than on (insert the date occurring 18 months after the date of coming into force of this Regulation), cause a georeferenced plan to be prepared by a professional or the holder of a university degree in biology or environmental science who has the qualifications required in the field, indicating the distance between the site of the activities and the environment concerned. The plan must be kept until 18 months following the closure of the quarry or sand pit and be provided to the Minister on request.

- **16.** It is prohibited to establish or enlarge a quarry or sand pit at a distance less than 100 m from the following locations:
- (1) an ecological reserve constituted or proposed under the Natural Heritage Conservation Act (chapter C-61.01) or any other natural environment designated by a plan under that Act;
 - (2) a park governed by the Parks Act (chapter P-9);
- (3) a habitat of a threatened or vulnerable wildlife or plant species that is demarcated on a chart prepared under the Act respecting the conservation and development of wildlife (chapter C-61.1) or the Act respecting threatened or vulnerable species (chapter E-12.01).
- **17.** A private access road to a quarry or sand pit must be located at a minimum distance of 25 m from any dwelling and public institution.

The first paragraph does not apply to a private access road of a quarry or sand pit established before 17 August 1977 that is laid out within the distance provided for in the first paragraph on (*insert the date of coming into force of this Regulation*). From that date,

it is however prohibited to reduce the distance between the access road and the dwellings and public institutions concerned.

18. A quarry or sand pit must be located at a minimum distance of 35 m from any public road.

In addition, where the strip of land outdistancing the quarry or sand pit from the public road belongs to the owner of that quarry or sand pit, it must remain wooded if that land is wooded.

The first and second paragraphs do not apply to quarries and sand pits situated north of the 55th parallel.

The first paragraph does not prevent the operation of a quarry or sand pit established before 17 August 1977 within the distance provided for in that paragraph if activities related to that operation were already carried out on (insert the date of coming into force of this Regulation). From that date, it is however prohibited to reduce the distance between the site of those activities and the public road.

19. It is prohibited to establish or enlarge a quarry or sand pit at a distance less than 10 m from any land belonging to a person other than the owner of that quarry or sand pit, unless either one is also in operation on that land.

CHAPTER V OPERATING STANDARDS

20. The operation of a quarry or sand pit in a lake, a steady-flow watercourse or a riparian shrub swamp of one of those environments is prohibited.

The operation of a quarry or sand pit is also prohibited in a marsh or an open peat bog.

The second paragraph does not apply to a quarry or sand pit whose operation in the environments referred to in that paragraph was authorized before (*insert the date of coming into force of this Regulation*) neither to a quarry or sand pit established before 17 August 1977 that began operating in such environments before (*insert the date of coming into force of this Regulation*).

- **21.** The operator of a quarry or sand pit must, until the permanent cessation of the mining of surface mineral substances, identify with visual signs or markers at least 1.5 m high,
 - (1) the limits of the quarry or sand pit;

(2) the maximum depth for the operation of the quarry or sand pit.

In the case of a quarry or sand pit established or enlarged as of (insert the date of coming into force of this Regulation) that is not located on lands in the domain of the State, the operator must cause the limits of the quarry or sand pit to be identified by a land surveyor and cause a plan indicating the coordinates to be prepared by the land surveyor, in the Québec plane coordinate system,

- (1) of the limits of the quarry or sand pit, specifying each of the apexes;
 - (2) of placed marks or markers;
- (3) of any dwelling or of any public institution located below
 - (a) 600 m from a quarry;
 - (b) 150 m from a sand pit;
- (4) of any site referred to in sections 13 to 19 for which a distance is prescribed.

Not later than 1 year after the plan referred to in the second paragraph has been prepared, the operator must send it to the Minister.

Subparagraph 2 of the first paragraph does not apply to a sand pit referred to in section 9 for which the operator made a declaration of compliance.

This section does not apply to a quarry or sand pit established before 17 August 1977.

- **22.** The operator of a quarry or sand pit that keeps topsoil in order to use it in the redevelopment and restoration of that quarry or sand pit must store that soil separately from other materials originating from or generated by the operation.
- 23. The operator of a quarry or sand pit may store or eliminate particles recovered by any catchment system used in that quarry or sand pit and sludge from sedimentation basins or slurry generated by the treatment of surface mineral substances that have not been recycled or used during backfilling.

The materials stored or eliminated that are referred to in the first paragraph may be mixed with the overburden of the quarry or sand pit.

CHAPTER VI

CONTAMINANT RELEASE STANDARDS AND CONTROL MEASURES

DIVISION I

NOISE

- **24.** The noise emitted by all the activities performed in a quarry or sand pit must not exceed, for any 1-hour interval measured at the dwelling or public institution, the highest of the following sound levels:
 - (1) the residual noise level;
- (2) a maximum reference noise level of 40 dBA between 7:00 p.m. and 7:00 a.m. and of 45 dBA between 7:00 a.m. and 7:00 p.m.

The first paragraph does not apply in respect of a dwelling owned or rented to the owner or operator of the quarry or sand pit or to educational institutions and tourist establishments when they are closed.

- **25.** The operator of a quarry or sand pit must evaluate, at least every 3 years, the noise emitted in the course of the activities where a dwelling or public institution is situated within
 - (1) 600 m from a quarry;
 - (2) 150 m from a sand pit.

The operator must have the sound level measurements required under this section taken by a professional having the required qualifications in the field. The professional must submit to the operator a report stating the measurements taken and also including the following information:

- (1) the professional's name, contact information and profession;
- (2) the geographical coordinates of the points of measurement and of the dwellings and public institutions present in the distances provided for in the first paragraph;
- (3) a description of the measurement device used, its accuracy and date of its last calibration;
- (4) the weather conditions and any other data or observation that may influence the measurement or propagation of the noise;
- (5) the date and time of the beginning and end of the measurement period;

- (6) a description of all the activities of the quarry or sand pit performed during the measurement period;
- (7) a declaration in which the professional attests that the information provided is accurate and that the measurements were carried out in keeping with good practice and generally accepted standards.

The operator of the quarry or sand pit must keep every report referred to in the second paragraph until the closure of the quarry or sand pit or for a period of 12 years following its production, whichever occurs first. The operator must provide a report to the Minister on request.

DIVISION II

DISCHARGED WATERS

- **26.** The waters that come from all the activities performed in a quarry or sand pit and that are discharged into the environment must meet the following standards:
- (1) the quantity of petroleum hydrocarbons (C10-C50) contained in the waters is less than or equal to 2 mg/l;
- (2) the quantity of suspended matter contained in the waters is less than or equal to 50 mg/l;
 - (3) the waters' pH ranges from 6 to 9.5.

DIVISION III PARTICLES

27. The particle emissions from equipment used in a quarry or sand pit, such as a crusher, a dryer, a screen, a conveyor, a grinder, an elevator, a hopper or a borer, and from the fall or transfer of materials carried out in a quarry or sand pit must not be visible at more than 2 m from the emission source.

In addition, the operator of the quarry or sand pit must establish mitigation measures to prevent particle emission from materials stored and from traffic and parking areas and private access roads of that quarry or sand pit.

- **28.** Every dust control liquid, other than water, used in a quarry or sand pit to control particle emissions must comply with the most recent version of standard BNQ 2410-300.
- **29.** Where a source of particle emissions situated in a quarry or sand pit is connected to a particle catchment system, the system must not emit into the atmosphere particles in a concentration greater than 30 mg/m³ of dry gas to the reference conditions, which are at a temperature of 25°C and a pressure of 101.3 kPa.

For the purposes of the first paragraph, the limit value for particle emission into the atmosphere is complied with if the conditions provided for in the first paragraph of section 199 of the Clean Air Regulation (chapter Q-2, r. 4.1) are met.

DIVISION IV VIBRATIONS

- **30.** A procedure for good blasting practices certified and signed by an engineer or a geologist must be implemented and kept up-to-date by the operator of a quarry where blasting work is carried out. The procedure must include
 - (1) a public communication program;
- (2) a vibration monitoring program, that is, air overpressure and particulate velocity.

The operator of a quarry must record in a register the data collected as part of a program referred to in sub-paragraph 2 of the first paragraph and the following information:

- (1) the name, contact information and profession of the person who carried out the measurements;
- (2) the geographical coordinates of the points of measurement and of the dwellings and public institutions concerned;
- (3) a description of the measurement device used, its accuracy and date of its last calibration;
- (4) the weather conditions and any other data or observation that may influence the measurement or propagation of vibrations;
- (5) the date and time of the beginning and end of the measurement period;
- (6) a declaration of the person having carried out the measurements in which the person attests that the measurements were carried out in keeping with the program and good practice and generally accepted standards.

The operator must keep the procedure of good practice for a 5-year period and the data recorded in the register for the same period from the date of their entry. The procedure and data must be provided to the Minister on request.

31. Blasting in a quarry is prohibited less than 600 m from a dwelling or public institution between 7:00 p.m. and 7:00 a.m.

The first paragraph does not apply in respect of a dwelling belonging or rented to the owner or operator of the quarry, or to educational institutions and tourist establishments when they are closed.

- **32.** Blasting carried out in a quarry must be performed in accordance with the following conditions:
- (1) no mineral substance is projected outside the quarry;
- (2) the particle velocity does not exceed 10 mm/s at the dwelling or public institution; and
- (3) air overpressure does not exceed 126 linear dB at the dwelling or public institution.

In a calendar year, the limit value prescribed by subparagraph 2 of the first paragraph may however be exceeded, up to a maximum of 15 mm/s, only once or up to a maximum of 10% of the total number of blasts during that period.

In a calendar year, the limit value prescribed by subparagraph 3 of the first paragraph may however be exceeded, up to a maximum of 130 linear dB, 2 times or up to a maximum of 20% of the total number of blasts during that period.

CHAPTER VII

FINANCIAL GUARANTEE

33. A financial guarantee is required of any operator of a quarry or sand pit to ensure the performance of the operator's redevelopment and restoration obligations.

The operator must provide the financial guarantee to the Minister before the beginning of the operation of the quarry or sand pit and indicate to the Minister the area of land that will be excavated for the entire duration of the guarantee.

The guarantee must be held throughout the duration of the mining of surface mineral substances and redevelopment and restoration activities and for a period of 18 months following the closure of the quarry or sand pit.

This Chapter does not apply to the State and its mandataries. It does not apply either to an operator who has furnished security under section 74 of the Act respecting the preservation of agricultural land and agricultural activities (chapter P-41.1) to restore the land to its former condition as agricultural land.

- **34.** The amount of the financial guarantee is set at
- (1) \$10,000 if the area of the land of the quarry or sand pit that is excavated for the entire duration of the guarantee is equal to or less than 1 ha;
- (2) \$10,000 multiplied by the number of hectares if the area of the land of the quarry or sand pit that is excavated for the entire duration of the guarantee is greater than 1 ha.

For the purposes of the first paragraph, an area of land restored more than 18 months before and an area of land excavated before 17 August 1977 are not considered to be an excavated area of land.

- **35.** The financial guarantee must be provided in the form of
- (1) a bank draft or a certified cheque made out to the Minister of Finance;
- (2) debt securities in Canadian dollars issued or guaranteed by the Gouvernement du Québec or any other government in Canada having a market value at least 10% greater than the amount of the guarantee calculated in accordance with section 34 and whose term is longer than the term of the guarantee by 12 months;
- (3) a security with a waiver of the benefits of division and discussion, issued by a legal person governed by the Act respecting insurance (chapter A-32), the Act respecting financial services cooperatives (chapter C-67.3) or the Bank Act (S.C. 1991, c. 46); or
- (4) an irrevocable letter of credit issued by a legal person referred to in subparagraph 3.

A guarantee in the form of a bank draft, certified cheque or debt securities must be deposited with the Bureau général de dépôts pour le Québec.

36. A financial guarantee provided in the form of a security or an irrevocable letter of credit must have a term of not less than 12 months. A proof of its renewal or a new guarantee must be provided to the Minister at least 60 days before the guarantee expires.

The guarantee must contain a clause setting at not less than 12 months after its expiry or rescission the time available to the Minister to file a claim with the legal person who issued the guarantee.

The guarantee must also provide that its modification or rescission may take effect only if prior notice of at least 60 days is sent by registered mail to the Minister.

Subject to the law applicable in Québec, a guarantee provided in the form of an irrevocable letter of credit must comply with the rules of the International Chamber of Commerce related to stand-by letters of credit as the rules read on the day the guarantee is issued.

37. The Minister uses the guarantee provided by the operator of a quarry or sand pit in all cases where the operator, despite a notice to remedy the failure, refuses or fails to execute an obligation with which the operator must comply under the Act or its regulations.

The guarantee may be used to pay or reimburse any expense related to the performance of the obligation involved.

CHAPTER VIII

REDEVELOPMENT AND RESTORATION

38. The purpose of redevelopment and restoration is to reinsert the quarry or sand pit into the environment after the permanent cessation of the mining of surface mineral substances. The quarry or sand pit is considered to be closed when the redevelopment and restoration are completed.

The redevelopment and restoration must in particular achieve the following objectives:

- (1) eliminating unacceptable risks to health and ensuring the safety of persons;
- (2) preventing the release of contaminants likely to adversely affect the environment;
- $(3) \ \ eliminating \ all \ long-term \ maintenance \ or \ follow-up; \\ and$
- (4) restoring the site to a condition compatible with its previous use.
- **39.** The operator of a quarry or sand pit must carry out redevelopment and restoration in accordance with the plan included in the operator's authorization issued under section 22 of the Act.
- **40.** The operator of a quarry or sand pit established before 17 August 1977 must, even in the absence of a redevelopment and restoration plan, redevelop and restore the excavated land since that date as part of the operation of the quarry or sand pit, in accordance with this Chapter.

In accordance with subparagraph *b* of paragraph 3 of section 3, every operator of a quarry or sand pit established before 17 August 1977 must, to implement an option referred to in that subparagraph for the redevelopment or restoration of the quarry or sand pit, first obtain prior authorization.

In the case where the operator retains any other option referred to in this Chapter, the operator must inform the Minister before beginning the redevelopment or restoration work of the quarry or sand pit.

- **41.** The redevelopment and restoration work must begin not later than 1 year after the permanent cessation of the mining of surface mineral substances of the quarry or sand pit.
- **42.** The redevelopment and restoration of a quarry or sand pit must be carried out using one or more of the following options, on the conditions covered by the provisions of this Chapter:
- (1) the revegetation of the land with the stored topsoil or fertilizing waste substances;
- (2) the levelling of the land and the reduction of the working faces;
 - (3) backfilling with one of the following matters:
 - (a) the overburden or surface mineral substances;
- (b) soils containing no contaminant due to a human activity;
- (c) sludge from sedimentation basins of the quarry or sand pit or sedimentation basins used in the transformation processes of dimension stone and cutting slurry generated by the treatment of surface mineral substances, insofar as the sludge or slurry meets the following conditions:
- i. their dryness, measured by a laboratory accredited by the Minister under section 118.6 of the Act, is equal to or greater than 15%;
 - ii. the sludge or slurry contains no free liquid;
- (d) particles recuperated by a catchment system installed in the quarry or sand pit and intended to prevent particle emissions into the atmosphere;
- (e) in the case of a quarry only, soils containing contaminants due to a human activity in a concentration less than or equal to the limit values provided for in Schedule I to the Land Protection and Rehabilitation Regulation (chapter Q-2, r. 37);
- (4) the restoration or creation of wetlands and bodies of water.

Despite the first paragraph, in the case of the operator of a sand pit having made a declaration of compliance referred to in section 9, the redevelopment and restoration of the sand pit must be carried out only by the levelling and revegetation of the excavated land.

- **43.** The redevelopment and restoration of a quarry or sand pit may also be carried out according to one of the following options:
 - (1) the development of a residual materials landfill;
- (2) the development of a space or the construction of a structure or works.

In order for the options to be implemented, the operator must, in the year preceding the year of closure of the quarry or sand pit, first obtain, as the case may be, an authorization in accordance with subparagraphs iii and iv of subparagraph *b* of paragraph 3 of section 3 or an amendment of the authorization in accordance with paragraph 2 of section 4.

A third person may also apply to the Minister for the issue of an authorization to carry out one of the options provided for in the first paragraph, in the stead and place of the operator, within the time set in the second paragraph and in accordance with section 3.

- **44.** The options referred to in subparagraphs 1, 2 and 3 of the first paragraph of section 42 must also meet the following conditions:
- (1) the ground leveling, reduction of working faces or backfilling must stabilize the slopes and, in the case of a sand pit, the final profile of the land must not exceed 30° from the horizontal unless the land is stabilized with a structure preventing any landslide or erosion;
- (2) the revegetation work, that is, seeding or planting, must allow to reconstitute, 18 months following the closure of the quarry or sand pit, a soil and a permanent natural vegetation cover that is still growing, except if the vegetation is harvested as part of recultivation of land.

If the option referred to in subparagraph 2 of the first paragraph of section 42 is retained for a quarry established after 17 August 1977 and located on the side of a hill, mountain, cliff or slope, the working face must be made up of benches not more than 10 m in height and the horizontal terraces at least 4 m must be vegetated, unless the operator shows that the objectives referred to in section 38 have been achieved.

Backfilling work in a quarry or sand pit, in accordance with subparagraph b of subparagraph 3 of the first paragraph of section 42 must not give rise to the deposit of contaminants due to a human activity in that quarry or sand pit.

At all times, backfilling work in a quarry using the soils referred to in subparagraphs b and e of subparagraph 3 of the first paragraph of section 42 must not give rise to the deposit of contaminants in a concentration greater than the limit values provided for in Schedule I to the Land Protection and Rehabilitation Regulation (chapter Q-2, r. 37).

45. The operator of a quarry or sand pit who does backfilling in accordance with subparagraph e of subparagraph 3 of the first paragraph of section 42 is required to verify the eligibility of the soils before they enter the quarry. To that end, the operator must, before receiving contaminated soils, confirm the nature and concentration values of the substances present in the soils on the basis of analysis reports submitted by the supplier and that includes a representative number of samples.

In addition, the operator of a quarry or sand pit who receives soils for backfilling purposes in accordance with subparagraphs b and e of subparagraph 3 of the first paragraph of section 42 must, upon receipt of the soils, take a sample and have it analyzed for each batch of soils less than or equal to 200 metric tons. In the case of a batch of soils greater than 200 metric tons, the operator must take an additional sample and have it analyzed for each additional fraction of soils less than or equal to 400 metric tons.

The analysis of the samples taken in accordance with this section must make it possible to identify the following compounds referred to in Schedule I to the Land Protection and Rehabilitation Regulation (chapter Q-2, r. 37):

- (1) monocyclic aromatic hydrocarbons (MAH) and polycyclic aromatic hydrocarbons (PAH);
 - (2) petroleum hydrocarbons (C10-C50);
 - (3) metals and metalloids;
- (4) if the material received consists of soils referred to in subparagraph *e* of subparagraph 3 of the first paragraph of section 42, any contaminant identified in the characterization report referred to in the first paragraph.

The analyses required for the purposes of this section must be made by a laboratory accredited by the Minister under section 118.6 of the Act.

46. For any backfilling under subparagraphs *b* and *e* of subparagraph 3 of the first paragraph of section 42, the operator of a quarry or sand pit must enter into a register the following information and documents:

- (1) the contact information of the soil supplier and that of the carrier;
- (2) in the case referred to in the first paragraph of section 45, the reports submitted by the supplier;
- (3) the nature and concentration of the substances present in the soils as well as the analysis reports produced by the laboratory after their receipt;
 - (4) the identification of the soils' place of origin;
 - (5) the date on which the soils are received;
- (6) the quantity of soils received, expressed in metric tons;
- (7) data for collecting and analyzing soils upon their receipt.

The operator of a quarry or sand pit must keep the register during the redevelopment and restoration and thereafter for at least 5 years from the closure date of the quarry or sand pit.

- **47.** The operator of a quarry that uses one of the options referred to in subparagraphs *b* and *e* of subparagraph 3 of the first paragraph of section 42 must send to the Minister, not later than on 31 January following each year during which the quarry is redeveloped and restored, an annual redevelopment and restoration report containing the following information and documents:
- (1) a compilation of the data collected in accordance with section 45;
- (2) a plan and the data stating the progression of the backfilling of soils in the quarry.

CHAPTER IX

MONETARY ADMINISTRATIVE PENALTIES

- **48.** A monetary administrative penalty of \$500 in the case of a natural person or \$2,500 in any other case may be imposed on anyone who fails
- (1) to send a copy of the declaration of compliance to the municipality in the territory of which the activity will be carried out, in contravention of the second paragraph of section 11;
- (2) to notify the Minister and the municipality of any change in the information provided in the declaration of compliance, in contravention of section 12;

- (3) to have the plan referred to in the third paragraph of section 15 prepared or fails to keep it or provide it to the Minister, in contravention of that paragraph;
- (4) to maintain the strip of land outdistancing the quarry or sand pit from a public road wooded, in contravention of the second paragraph of section 18;
- (5) to have visual signs or markers installed, in accordance with the first paragraph of section 21;
- (6) to have the plan prescribed by the second paragraph of section 21 prepared;
- (7) to send to the Minister the plan referred to in the second paragraph of section 21, within the time prescribed by the third paragraph of that section;
- (8) to store the topsoil separately from other materials, in contravention of section 22;
- (9) to store or eliminate particles or sludge or slurry referred to in the first paragraph of section 23;
- (10) to have the measurement of the sound levels taken in the cases provided for in the first paragraph of section 25, at the intervals provided for in that paragraph;
- (11) to have the sound levels taken by a professional, in accordance with the second paragraph of section 25;
- (12) to keep every report of the sound level measurements or to provide them to the Minister, in accordance with the third paragraph of section 25;
- (13) to put in place mitigation measures to prevent particle emission, in contravention of the second paragraph of section 27;
- (14) to use a dust control liquid complying with the standard prescribed in section 28;
- (15) to implement and keep up-to-date a procedure for the good use of blasting, in accordance with the first paragraph of section 30;
- (16) to record in a register the data collected as part of a vibration monitoring program, in contravention of the second paragraph of section 30;
- (17) to keep or to provide the Minister with the procedure for the good use of blasting, in accordance with the third paragraph of section 30;
- (18) to provide the Minister with the financial guarantee and indicate to the Minister the area of land that will be excavated for the entire duration of the guarantee, within the time prescribed by the second paragraph of section 33;

- (19) to hold a financial guarantee for the duration and period provided for in the third paragraph of section 33;
- (20) to provide the Minister with a financial guarantee in the amount calculated in accordance with the first paragraph of section 34;
- (21) to provide a financial guarantee in one of the forms referred to in the first paragraph of section 35;
- (22) to provide the Minister with proof of renewal of the financial guarantee or with a new financial guarantee, within the time prescribed in the first paragraph of section 36;
- (23) to carry out the redevelopment and restoration of a quarry or sand pit in accordance with the plan included in the authorization, in contravention of section 39;
- (24) to redevelop and restore the excavated land since 17 August 1977, in contravention of the first paragraph of section 40:
- (25) to inform the Minister before beginning redevelopment and restoration work, in contravention of the third paragraph of section 40;
- (26) to begin the redevelopment and restoration work within the time prescribed in section 41;
- (27) to redevelop and restore a quarry or sand pit using one or more of the options provided for in section 42 or in the first paragraph of section 43, on the conditions indicated therein;
- (28) to verify the eligibility of soils before they enter a quarry, in the case and on the conditions provided for in the first paragraph of section 45;
- (29) to take or analyze a sample of soils when they are received, in the cases and on the conditions provided for in the second and third paragraphs of section 45;
- (30) to have the analyses prescribed by the first and second paragraphs of section 45 carried out by an accredited laboratory, in contravention of the fourth paragraph of that section;
- (31) to enter in a register the information referred to in the first paragraph of section 46 or to keep it for the period provided for in the second paragraph of that section, in the cases and on the conditions provided for therein;
- (32) to send to the Minister the annual report referred to in section 47, within the time prescribed therein.

- **49.** A monetary administrative penalty of \$750 in the case of a natural person or \$3,500 in any other case may be imposed on anyone who fails to comply with the blasting prohibition on the conditions or during the periods provided for in the first paragraph of section 31.
- **50.** A monetary administrative penalty of \$1,000 in the case of a natural person or \$5,000 in any other case may be imposed on anyone who
- (1) fails to obtain an authorization in the cases provided for in section 3;
- (2) fails to obtain an amendment of authorization in the cases provided for in section 4;
- (3) establishes or enlarges a quarry or sand pit in a protection zone of a water withdrawal, in contravention of section 14;
- (4) fails to comply with the standards regarding the minimum distance between a quarry or sand pit and a lake, a steady-flow watercourse, a riparian shrub swamp of one of those environments, a marsh or an open peat bog, in contravention of the first paragraph of section 15;
- (5) reduces the distance between a quarry or sand pit and a lake, a steady-flow watercourse, a riparian shrub swamp of one of those environments, a marsh or an open peat bog, in contravention of the second paragraph of section 15;
- (6) fails to submit an application for authorization when planning to implement an option referred to in the second paragraph of section 40, in contravention of that paragraph;
- (7) fails to submit an application for authorization or an amendment of authorization before implementing one of the options provided for in the first paragraph of section 43, within the time prescribed in the second paragraph of that section.
- **51.** A monetary administrative penalty of \$1,500 in the case of a natural person or \$7,500 in any other case may be imposed on anyone who
- (1) establishes a quarry or sand pit within any of the territories listed in the first paragraph of section 13, in contravention of that paragraph;
- (2) enlarges a quarry or sand pit within any of the territories listed in the first paragraph of section 13, in contravention of the second paragraph of that section;

- (3) fails to comply with the standard regarding the minimum distance between a quarry or sand pit and an ecological reserve or any other natural environment designated by a plan, a park or the habitat of a wildlife or plant species, in contravention of section 16;
- (4) fails to comply with the standard regarding the minimum distance between a private access road and a dwelling or a public institution, in contravention of the first paragraph of section 17;
- (5) reduces the distance between the private access road to a quarry or sand pit and the dwellings and public institutions, in contravention of the second paragraph of section 17:
- (6) fails to comply with the standard regarding the minimum distance between the quarry or sand pit and a public road, in contravention of the first paragraph of section 18;
- (7) reduces the distance between the location of the activities of a quarry or sand pit and the public road, in contravention of the fourth paragraph of section 18;
- (8) fails to comply with the standard regarding the minimum distance between a quarry or sand pit and any land belonging to a person other than the owner of that quarry or sand pit, in contravention of section 19;
- (9) operates a quarry or sand pit in a lake, a steady-flow watercourse or a riparian shrub swamp of one of those environments, a marsh or an open peat bog in contravention of the first or second paragraph of section 20.
- **52.** A monetary administrative penalty of \$2,000 in the case of a natural person or \$10,000 in any other case may be imposed on anyone who fails to comply with
- (1) the noise standards in the course of all the activities in a quarry or sand pit prescribed by the first paragraph of section 24;
- (2) the standards regarding the waters originating from all the activities performed in a quarry or sand pit prescribed by section 26;
- (3) the particle emission standard prescribed by the first paragraph of section 27;
- (4) the particle emission standard regarding a particle catchment system prescribed by the first paragraph of section 29;
- (5) the conditions governing blasting prescribed by section 32.

CHAPTER X PENAL SANCTIONS

- graph of section 11, section 12, the third paragraph of section 15, the second paragraph of section 18, section 21 or 22, the first paragraph of section 23, section 25, the second paragraph of section 28 or 30, the second or third paragraph of section 33, the first paragraph of section 34, 35 or 36, section 39, the first paragraph of section 40, section 41 or 42, the first paragraph of section 43 or section 45, 46 or 47 commits an offence and is liable to a fine of \$2,500 to \$250,000, in the case of a natural person, or \$7,500 to \$1,500,000 in any other case.
- **54.** Every person who contravenes the first paragraph of section 31 commits an offence and is liable to a fine of \$4,000 to \$250,000, in the case of a natural person, or \$12,000 to \$1,500,000 in any other case.

55. Every person who

- (1) contravenes section 3, 4 or 14, the first or second paragraph of section 15 or the second paragraph of section 40 or section 43.
- (2) makes a declaration, communicates information or files a document that is false or misleading, pursuant to this Regulation,

commits an offence and is liable, in the case of a natural person, to a fine of \$5,000 to \$500,000 or, despite article 231 of the Code of Penal Procedure (chapter C-25.1), to a maximum term of imprisonment of 18 months, or to both the fine and imprisonment, or, in any other case, to a fine of \$15,000 to \$3,000,000.

- **56.** Every person who contravenes section 13, 16 or 17, the first or fourth paragraph of section 18, section 19 or the first or second paragraph of section 20 commits an offence and is liable, in the case of a natural person, to a fine of \$8,000 to \$500,000 or, despite article 231 of the Code of Penal Procedure (chapter C-25.1), to a maximum term of imprisonment of 18 months, or to both the fine and imprisonment, or, in any other case, to a fine of \$24,000 to \$3,000,000.
- **57.** Every person who contravenes the first paragraph of section 24, 26, 27 or 29 or section 32 commits an offence and is liable, in the case of a natural person, to a fine of \$10,000 to \$1,000,000 or, despite article 231 of the Code of Penal Procedure (chapter C-25.1), to a maximum term of imprisonment of 3 years, or to both the fine and imprisonment, or, in any other case, to a fine of \$30,000 to \$6,000,000.

58. Every person who contravenes any other obligation imposed by this Regulation and for which no penalty is otherwise provided also commits an offence and is liable, if no other penalty is provided for in this Chapter or in the Act, to a fine of \$1,000 to \$100,000, in the case of a natural person, or of \$3,000 to \$600,000 in any other case.

CHAPTER XI TRANSITIONAL

- **59.** The first paragraph of section 21 applies as of (insert the date occurring 3 years after the date of coming into force of this Regulation) to every operator of a quarry or sand pit established on or after 17 August 1977 but before (insert the date of coming into force of this Regulation).
- **60.** Section 24 applies as of (insert the date occurring 3 years after the date of coming into force of this Regulation)
- (1) to any operator of a quarry or sand pit established before (insert the date of coming into force of this Regulation) and for which no noise standard was applicable under the Regulation respecting pits and quarries (chapter Q-2, r. 7), as it read on (insert the date preceding the date of coming into force of this Regulation);
- (2) to any operator of a quarry or sand pit established before 17 August 1977.

The sound level measurement required under section 25 must be carried out not later than on (insert the date occurring 3 years after the date of coming into force of this Regulation) by any operator of a quarry or sand pit established before (insert the date of coming into force of this Regulation).

Any noise standard provided for in section 12 of the Regulation respecting pits and quarries, as it read on (insert the date preceding the date of coming into force of this Regulation), or prescribed in the operator's authorization, that applies to a quarry or sand pit on that date continues to apply to the quarry or sand pit until (insert the date preceding the date occurring 3 years after the date of coming into force of this Regulation).

61. Section 29 applies as of (insert the date occurring 3 years after the date of coming into force of this Regulation) to any operator of a quarry or sand pit established before (insert the date of coming into force of this Regulation).

Section 32 of the Regulation respecting pits and quarries (chapter Q-2, r. 7), as it read on (insert the date preceding the date of coming into force of this Regulation), continues to apply to that quarry or sand pit until (insert the date preceding the date occurring 3 years after the date of coming into force of this Regulation).

62. Section 30 and paragraphs 2 and 3 of section 32 apply as of (insert the date occurring 3 years after the date of coming into force of this Regulation) to any operator of a quarry established before (insert the date of coming into force of this Regulation).

Section 34 of the Regulation respecting pits and quarries (chapter Q-2, r. 7), as it read on (insert the date preceding the date of coming into force of this Regulation), continues to apply to that quarry until (insert the date preceding the date occurring 3 years after the date of coming into force of this Regulation).

63. Chapter VII applies to any operator of a quarry or sand pit established before (*insert the date of coming into force of this Regulation*) only to the extent where the operator has not finished the redevelopment and restoration of the quarry or sand pit on (*insert the date occurring 3 years after the date of coming into force of this Regulation*). Not later than on that date, the operator is required to provide the Minister with a guarantee in accordance with the conditions provided for in that Chapter.

Any guarantee that is required from the operator of a sand pit on (insert the date preceding the date of coming into force of this Regulation) must be maintained, in accordance with the conditions in force on that date, until (insert the date preceding the date occurring 3 years after the date of coming into force of this Regulation).

CHAPTER XII

FINAL

- **64.** This Regulation replaces the Regulation respecting pits and quarries (chapter Q-2, r. 7).
- **65.** This Regulation comes into force on the fifteenth day following the date of its publication in the *Gazette officielle du Québec*.

SCHEDULE I PROHIBITED TERRITORIES (section 13)

[TRANSLATION]

PROVINCE OF QUÉBEC

MUNICIPALITIES: VILLE DE SAINT-BRUNO-DE-MONTARVILLE AND VILLE DE SAINTE-JULIE

REGIONAL COUNTY MUNICIPALITY: OUTSIDE RCM AND MARGUERITE-D'YOUVILLE

TECHNICAL DESCRIPTION

TERRITORY OF MONT SAINT-BRUNO

In reference to the municipal plan of Saint-Bruno-de-Montarville published by the Ministère des Transports du Québec (August 2014) and to the plan of the cadastre of Québec of the registration divisions of Chambly and Verchères (data extracted from Infolot on 27 February 2017), all the following territory:

Starting from the southwestern apex of lot 2 420 823, that is, point "1" appearing on the plan attached to this description, being the "STARTING POINT":

Thence, southwesterly, following the northwestern right of way of boulevard Sir-Wilfrid-Laurier (route 116) (lots 2 420 748 and 2 420 747) to the northeastern right of way of boulevard de Boucherville (lot 2 420 735), that is, up to point "2";

Thence, northwesterly, following the northeastern right of way of the said boulevard (lots 2 420 735, 2 420 736, part 2 420 754, 2 420 778 to 2 740 780 and pt 2 420 669), to the western right of way of chemin De La Rabastalière Est (lot 2 420 669), that is, up to point "3";

Thence, in a general southwesterly direction, following the said right of way (lots 2 420 669, 2 420 810 and 2 420 667) to the northeastern right of way of rue Montarville (lot 2 114 968), that is, up to point "4";

Thence, northwesterly, following the said right of way (lots 2 114 968, 2 420 666, 2 420 664, 2 114 964, 2 114 914, 2 420 629 and 2 114 906), then following the northeastern limit of lots 2 348 482, 2 348 481, 2 111 997, 2 111 998, 2 114 893, 2 111 982, 2 111 995, 2 111 994, 2 111 993, 2 114 741, 2 111 991, 2 228 936, then following the northeastern right of way of rue Frontenac Est (lot 2 114 903), to the southeastern limit of lot 2 348 486, then along a bearing of 308°32'45" over a distance of thirty-seven metres and forty-four hundredths (37.44 m) to the southeastern right of way of Montée Montarville (southeastern apex of lot 2 111 851), that is, up to point "5";

Thence, northeasterly, following the southeastern limit of lots 2 111 851, 2 228 926 and 2 229 006, then along a bearing of 37°01'22" over a distance of four hundred and twenty-four metres and sixty-three hundredths (424.63 m) to the southeastern right of way of rang des Vingt-Cinq Est (lot 2 420 604), then following the said right of way (lots 2 420 604, 2 420 588 and 2 420 824), then the right of way of chemin du Fer-à-Cheval (lots 2 451 967, 5 432 640 and 5 432 643), to the southwestern right of way of rue Jacquelin-Beaulieu, that is, up to point "6";

Thence, northeasterly, following the arc of a circle of fifteen metres and twenty-four hundredths (15.24 m) and of four hundred and sixty-two metres and fifty hundredths of internal radius (462.50 m), to the northeastern right of way of rue Jacquelin-Beaulieu, then following the eastern right of way of chemin du Fer-à-Cheval (lot 5 432 643), to the oil pipeline of "Montreal Pipeline", that is, up to point "7";

Thence, southeasterly, following the oil pipeline along a bearing of 115°20'04" over a distance of one thousand three hundred and sixty-nine metres and eight hundredths (1,369.08 m) to the western limit of lot 2 420 481, boundary separating the towns of Sainte-Julie and Saint-Bruno-de-Montarville, that is, up to point "8";

Thence, northerly and southeasterly, following the said limit (western and northeastern limits of lot 2 420 481), to the boundary separating the towns of Saint-Bruno-de-Montarville and Saint-Basile-le-Grand (lot 3 410 415), that is, up to point "9";

Thence, southerly, following the said limit (eastern limit of lots 2 420 481, 2 420 475 and 2 420 480), to the northwestern right of way of rang des Vingt (lot 2 452 048), that is, up to point "10";

Thence, southwesterly, following the said right of way (lot 2 452 048), to the western apex of lot 2 452 048, then along a bearing of 214°17′14″ over a distance of thirty-seven metres and eighty-seven hundredths (37.87 m), then along a bearing of 202°44′29″ over a distance of thirty metres and seventy-six hundredths (30.76 m), to the eastern apex of lot 2 420 453, then again following the right of way (lot 2 420 823) over a distance of seven hundred and eighty-seven metres and forty-one hundredths (787.41 m), that is, up to point "11";

Thence, southwesterly, along a bearing of 206°31'07" over a distance of eighty-eight metres and sixty-eight hundredths (88.68 m), then again following the right of way (lot 2 420 823), to return to the "STARTING POINT", number "1" in the attached plan.

The distances in the document are in metres (SI).

The bearings in the document are in reference to the SCOPQ system (zone 8) NAD 83.

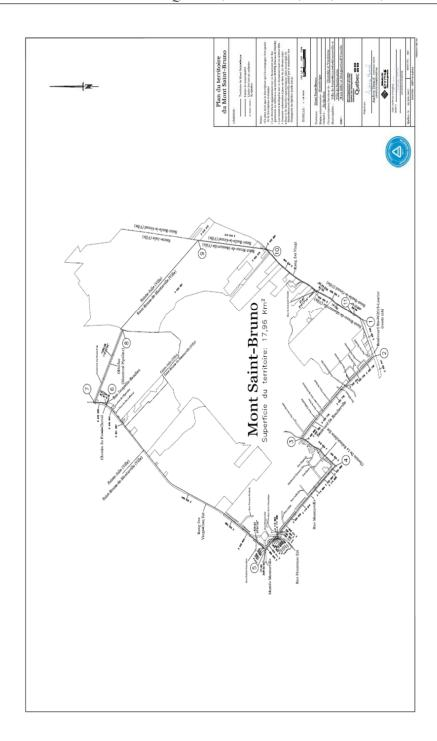
The point coordinates are:

	SCOPQ coordinates		
Point number	Y	Х	
1	5042557	319654	
2	5042279	319006	
3	5043784	317615	
4	5043085	317133	
5	5044527	315722	
6	5047849	318184	
7	5048103	318227	
8	5047517	319464	
9	5045938	320994	
10	5044524	320842	
11	5042725	319744	

That description was prepared for the Gouvernement du Québec, represented by its Minister of Sustainable Development, the Environment and the Fight Against Climate Change.

The plan that accompanies the description is an integral part of this technical description.

PREPARED AT QUÉBEC MY MINUTES.	, ON 29 JUNE 2017, UNDER NUMBEI	R 251 OF
FILE GBY10103603		
-	Audrey HAMEL (2577)	
CERTIFIED TRUE COPY	LAND SURVEYOR	
ISSUED ON		
BY:		



[TRANSLATION]

PROVINCE OF QUÉBEC

MUNICIPALITIES: VILLE DE MONT SAINT-HILAIRE, SAINT-JEAN-BAPTISTE AND PAROISSE DE SAINTE-MARIE-MADELEINE

REGIONAL COUNTY MUNICIPALITY: LA VALLÉE-DU-RICHELIEU

TECHNICAL DESCRIPTION

TERRITORY OF MONT SAINT-HILAIRE

In reference to the municipal plan of Ville de Mont Saint-Hilaire published by the Ministère des Transports du Québec (August 2014) and to the plan of the cadastre of Québec, of the registration division of Rouville (data extracted from Infolot on 27 February 2017), all the following territory:

Starting from the intersection of the southern right of way of boulevard Sir-Wilfrid-Laurier (route 116) (lot 3 956 714) with the eastern right of way of rue Fortier (lot 5 648 298), that is, point "1" appearing on the plan attached to this description, being the "STARTING POINT";

Thence, in a general northeasterly direction, following the southeastern right of way of the said boulevard (lots 3 956 714, 3 956 787, 2 349 006, 2 348 998, 2 349 299, 1 817 447, 1 817 673, 1 817 829, 2 349 300, 1 818 533 and 1 818 511) to the southwestern right of way of chemin Benoit (route 229) (lot 1 818 284), that is, up to point "2";

Thence, in a general southeasterly direction, following the said right of way (lots 1 818 284 and 1 818 472), to the northeast apex of lot 1 818 510, then along a bearing of 131°56'06" over a distance of thirteen metres and thirty hundredths (13.30 m), then following the northeastern limit of lot 2 369 378 to the western right of way of chemin des Carrières (northeastern apex of lot 2 369 378), that is, up to point "3";

Thence, in a southerly and southwesterly direction, following the said right of way (lot 2 768 505), then along a bearing of 215°08'59" over a distance of thirty-six metres and seven hundredths (36.07 m) to the western limit of lot 1 818 510, then southerly, always following the said right of way to the southwestern limit of the said lot, that is, up to point "4";

Thence, in a general southeasterly direction, following the said limit and the dividing limit between Municipalité de Saint-Jean-Baptiste and Paroisse de Sainte-Marie-Madeleine (southwestern limit of lot 2 369 374, southwestern and southeastern limits of lot 2 366 117, and northeastern limit of lots 4 148 899 and 4 148 906), then the southern limit of lot 4 150 479, to the western right of way of chemin des Lots (lot 4 150 468), that is, up to point "5";

Thence, in a general southwesterly direction, following the western and northwestern right of way of the said road and rue Noiseux (lots 4 150 468, 4 150 429, 4 150 428, 4 150 427, 4 150 426 and 4 150 386), then along a bearing of 83°25'59" over a distance of twelve metres and four hundredths (12.04 m) to the northwestern limit of lot 2 349 318, then southwesterly, always following the said right of way, to the northeastern right of way of chemin de la Montagne (lot 5 054 702), that is, up to point "6";

Thence, in a general northwesterly direction, following the said right of way (lots 5 054 702, 2 349 305, 1 819 524, 2 349 314, 2 349 313, 2 349 312, 2 349 311 and 1 816 322), to the southeastern right of way of chemin Ozias-Leduc (lot 2 349 319), that is, up to point "7";

Thence, in a general northerly direction, following the said right of way (lots 2 349 319, 3 271 276, 3 271 278, 3 271 280, 3 271 282, 3 271 284, 3 271 286, 3 271 288, 3 271 290, 3 271 292, 3 271 294, 3 956 776, 3 956 780, 3 236 483, 3 956 781 and 3 271 300), then the northeastern right of way of rue Fortier (lots 3 956 806, 3 956 807, 3 956 791, 3 956 786 and 5 648 298), to the southern right of way of boulevard Sir-Wilfrid-Laurier, to return to the "STARTING POINT", number "1" in the attached plan.

The distances in the document are in metres (SI).

The bearings in the document are in reference to the SCOPQ system (zone 8) NAD 83.

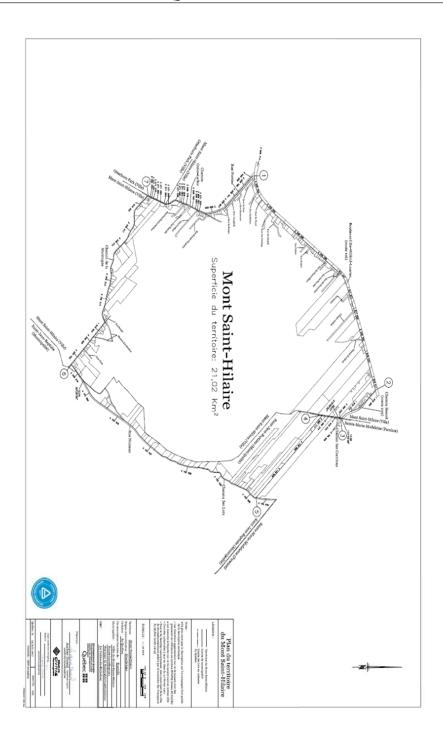
The point coordinates are:

	00000	
	SCOPQ coordinates	
Point number	Y	X
1	5046930	328880
2	5049421	332561
3	5048709	333060
4	5048334	332986
5	5046965	334416
6	5043167	332122
7	5044747	329229

That description was prepared for the Gouvernement du Québec, represented by its Minister of Sustainable Development, the Environment and the Fight Against Climate Change.

The plan that accompanies the description is an integral part of this technical description.

MY MINUTES.	, ON 29 JUNE 2017, UNDER NUMBER
FILE GBY10103603	
	Audrey HAMEL (2577)
	LAND SURVEYOR
CERTIFIED TRUE COPY	
BY:	



PROVINCE OF QUÉBEC

MUNICIPALITIES: ROUGEMONT, SAINT-DAMASE AND SAINT-JEAN-

BAPTISTE

REGIONAL COUNTY MUNICIPALITIES: ROUVILLE, LES MASKOUTAINS AND LA VALLÉE-DU-RICHELIEU

TECHNICAL DESCRIPTION

TERRITORY OF MONT ROUGEMONT

In reference to the municipal plan of Rougemont published by the Ministère des Transports du Québec (June 2014) and to the plan of the cadastre of Québec of the registration divisions of Saint-Hyacinthe and Rouville (data extracted from Infolot on 27 February 2017), all the following territory:

Starting from the intersection of the eastern right of way of rang du Cordon (lot 2 768 476) with the dividing line between lots 4 914 295 and 5 263 146, that is, point "1" appearing on the plan attached to this description, being the "STARTING POINT";

Thence, in a southeasterly direction, following the northeastern limit of lot 4 914 295 to the western limit of lot 2 365 921, that is, up to point "2";

Thence, in a northerly direction, following the western limit of the said lot, to the southern right of way of rang Marie-Anne (lot 2 366 169), that is, up to point "3";

Thence, in an easterly direction, following the southern right of way of rang Marie-Anne (lots 2 366 169, 2 706 404 and 2 945 325), to the western right of way of rang du Haut-Corbin (route 231) (lot 2 706 387), that is, up to point "4";

Thence, in a general southerly direction, following the western and southwestern right of way of the said range (lots 2 706 387, 2 706 388, 2 706 390, 2 706 389 and 2 706 325), then the western and northwestern right of way of La Grande-Caroline (route 231) (lots 5 979 550, 5 979 549, 5 979 548, 5 979 547, 5 979 546, 5 979 545, 5 979 544, 5 979 543, 5 979 542, 5 979 541, 5 979 532, 5 979 540, 5 979 531, 5 979 530, 5 979 529, 5 979 539, 5 979 538, 5 979 537, 5 979 536, 5 979 535, 5 979 534, 5 979 533, 6 011 583, 1 715 834, 1 715 833, 1 715 832, 1 715 823, 1 715 824, 1 715 827 and 1 715 828), to the northeastern right of way of rue Principale (lot 1 715 861), that is, up to point "5";

Thence, in a general northwesterly direction, following the said right of way (lots 1715 861, 1715 869, 1715 870, 1715 863 and 1715 864), then the northeastern, eastern and southeastern right of way of rang de la Montagne (route 229), (lots 1715 892, 1716 080, 1715 808, 1715 807, 1715 803 and 1715 800), to the eastern right of way of rang du Cordon (lot 2926 581), that is, up to point "6";

Thence, in a northerly direction, following the said right of way (lots 2 926 581, 4 150 483, 4 150 484, 4 150 491, 4 150 492, 2 768 476) to return to the "STARTING POINT", number "1" in the attached plan.

The distances in the document are in metres (SI).

The bearings in the document are in reference to the SCOPQ system (zone 8) NAD 83.

The point coordinates are:

	SCOPQ coordinates	
Point number	Y	Х
1	5041693	338056
2	5040386	339302
3	5040771	339433
4	5040933	341754
5	5032700	339979
6	5037500	336526

That description was prepared for the Gouvernement du Québec, represented by its Minister of Sustainable Development, the Environment and the Fight Against Climate Change.

The plan that accompanies the description is an integral part of this technical description.

PREPARED AT QUÉBEC, ON 29 JUNE 2017, UNDER NUMBER 250 OF MY MINUTES.

FILE GBY10103603

Audrey HAMEL (2577) LAND SURVEYOR

CERTIFIED TRUE COPY		
SSUED ON		
BY:		



PROVINCE OF QUÉBEC

MUNICIPALITY: MONT-SAINT-GRÉGOIRE

REGIONAL COUNTY MUNICIPALITY: LE HAUT-RICHELIEU

TECHNICAL DESCRIPTION

TERRITORY OF MONT SAINT-GRÉGOIRE

In reference to the municipal plan of Mont-Saint-Grégoire published by the Ministère des Transports du Québec (June 2014) and to the plan of the cadastre of Québec of the registration division of Saint-Jean (data extracted from Infolot on 27 February 2017), all the following territory:

Starting from the intersection of the eastern right of way of chemin du Sous-Bois (lot 4 160 154), with the dividing limit between the municipalities of Mont-Saint-Grégoire and Sainte-Angèle-de-Monnoir, that is, point "1" appearing on the plan attached to this description, being the "STARTING POINT";

Thence, in a southeasterly direction, following the dividing limit between the municipalities (southwestern limit of lots 4 110 577 and 1 713 845), to the northwestern right of way of rang de la Montagne (lot 4 160 161), that is, up to point "2";

Thence, in a general southwesterly direction, following the said right of way (lots 4 160 161 and 4 160 150), to the northeastern right of way of chemin du Sous-Bois (lot 4 160 149), that is, up to point "3";

Thence, in a general northerly direction, following the said right of way (lots 4 160 149, 4 160 130, 4 160 152 and 4 160 154) to return to the "STARTING POINT", number "1" in the attached plan.

The distances in the document are in metres (SI).

The bearings in the document are in reference to the SCOPQ system (zone 8) NAD 83.

The point coordinates are:

	SCOPQ coordinates	
Point number	Y	Х
1	5025641	332349
2	5024492	333535
3	5023297	332398

That description was prepared for the Gouvernement du Québec, represented by its Minister of Sustainable Development, the Environment and the Fight Against Climate Change.

The plan that accompanies the description is an integral part of this technical description.

PREPARED AT QUÉBEC, ON 29 JUNE 2017, UNDER NUMBER 252 OF MY MINUTES.

FILE GBY10103603	
	Audrey HAMEL (2577)
	LAND SURVEYOR
CERTIFIED TRUE COPY	
ISSUED ON	
ву:	



PROVINCE OF QUÉBEC

MUNICIPALITIES: SAINT-PAUL-D'ABBOTSFORD AND VILLE DE

SAINT-PIE

REGIONAL COUNTY MUNICIPALITIES: ROUVILLE, LES

MASKOUTAINS

TECHNICAL DESCRIPTION

TERRITORY OF MONT YAMASKA

In reference to the municipal plan of Saint-Paul-d'Abbotsford published by the Ministère des Transports du Québec (June 2014) and to the plan of the cadastre of Québec of the registration divisions of Rouville and Saint-Hyacinthe (data extracted from Infolot on 27 February 2017), all the following territory:

Starting from the intersection of the northwestern right of way of rue Principale Est (route 112) (lot 3 518 126), with the northeastern right of way of the railroad (lot 3 518 172), that is, point "1" appearing on the plan attached to this description, being the "STARTING POINT";

Thence, in a general northerly direction, following the said right of way of the railroad (lots 3 518 172, 3 518 183, 3 518 085 and 3 518 086), to the southeastern right of way of rang Elmire, that is, up to point "2";

Thence, in a general easterly direction, following the said right of way (lot 3 851 044), then the right of way of rang d'Émileville (lots 2 972 100 and 2 972 099), then following the southern right of way of rang du Haut-de-la-Rivière Sud (lots 2 979 099, 2 972 103, 2 972 098, 2 972 091, 2 972 102, 2 972 090, 2 972 101, 2 972 089 and 2 972 063), to the southwestern right of way of Grand rang Saint-Charles, that is, up to point "3";

Thence, in a general southerly direction, following the said right of way (lots 2 972 063, 3 518 115, 3 518 106, 3 518 110, 3 518 116 and 3 518 117) to the northern right of way of rue Principale Est (route 112), that is, up to point "4";

Thence, in a general westerly direction, following the said right of way (lots 3 518 119, 3 518 120 and 3 518 241) to the western right of way of rue Southière (lot 3 518 215), that is, up to point "5";

Thence, in a southerly direction, following a bearing of 217°53'16" over a distance of nineteen metres and forty-one hundredths (19.41 m), then, following the western limit of lot 3 518 739 to its southern limit, then following a bearing of 192°30'10" over a distance of nine metres and fourteen hundredths (9.14 m) to the northern limit of lot 3 516 683, that is, up to point "6":

Thence, westerly, following the said limit to the eastern right of way of Petit rang Saint-Charles (lot 3 518 136), then following a bearing of 281°44′58" over a distance of eighteen metres and nineteen hundredths (18.19 m) to the northeastern apex of lot 3 517 331, then following the northern limit of the said lot and lots 5 300 460 and 5 300 459 to the western limit of the latter, that is, up to point "7";

Thence, northerly, following the western limit of lot 3 519 101, then following a bearing of 11°42′33" over a distance of seventy metres and thirty-two hundredths (70.32 m) to the southwestern apex of lot 3 518 611, then following the western limit of the said lot to its northwestern apex, then following a bearing of 11°31′26" over a distance of one hundred and nineteen metres and sixty-seven hundredths (119.67 m) to the southwestern apex of lot 3 518 371, then following the western limit of the said lot to the southern right of way of rue Principale Est (route 112) (lot 3 518 248), then following a bearing of 11°56′37" over a distance of thirteen metres and twenty-five hundredths (13.25 m) to its northern right of way, that is, up to point "8";

Thence, in a general westerly direction, following the said right of way (lots 3 518 248 to 3 518 250, 3 518 258 and 3 518 126) to return to the "STARTING POINT", number "1" in the attached plan.

The distances in the document are in metres (SI).

The bearings in the document are in reference to the SCOPQ system (zone 8) NAD 83.

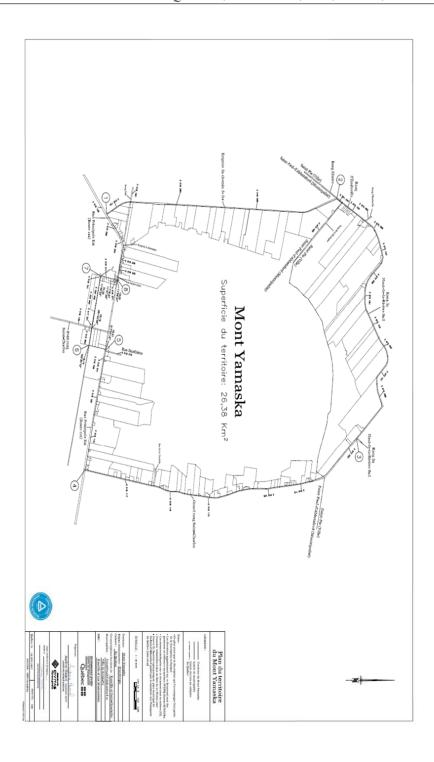
The point coordinates are:

	SCOPQ coordinates	
Point number	Y	Х
1	5032937	352168
2	5037759	351910
3	5038169	355940
4	5032486	356476
5	5032914	354461
6	5032560	354378
7	5032804	353202
8	5033163	353276

That description was prepared for the Gouvernement du Québec, represented by its Minister of Sustainable Development, the Environment and the Fight Against Climate Change.

The plan that accompanies the description is an integral part of this technical description.

PREPARED AT QUÉBEC MY MINUTES.	, ON 29 JUNE 2017, UNDER NUMBER 255 OF
FILE GBY10103603	
	Audrey HAMEL (2577) LAND SURVEYOR
CERTIFIED TRUE COPY	
ISSUED ON	
BY:	



PROVINCE OF QUÉBEC

MUNICIPALITIES: VILLE DE BROMONT AND VILLE OF LAC-BROME

REGIONAL COUNTY MUNICIPALITY: BROME-MISSISQUOI

TECHNICAL DESCRIPTION

TERRITORY OF MONT BROME

In reference to the municipal plan of the towns of Bromont and Lac-Brome published by the Ministère des Transports du Québec (August 2014) and to the plan of the cadastre of Québec of the registration divisions of Brome and Shefford (data extracted from Infolot on 27 February 2017), all the following territory:

Starting from the intersection of the southeastern right of way of rue Shefford (route 241) (lot 2 591 977) with the southwestern natural highwater mark of rivière Yamaska (left bank), that is, point "1" appearing on the plan attached to this description, being the "STARTING POINT";

Thence, in a general southeasterly direction following the southwestern natural high-water mark of rivière Yamaska (left bank) to a point situated at the northeastern limit of lot 2 593 948, at a distance of thirty-three metres and ninety-seven hundredths (33.97 m) from the northern apex of that lot, that is, up to point "2";

Thence, southerly, along a bearing of 179°59'27" over a distance of two hundred and one metres and forty-six hundredths (201.46 m) to the southern limit of lot 3 581 215, that is, up to point "3";

Thence, westerly, following the said limit then the southern limit of lot 3 581 216 over a distance of fifty-four metres and seventy-eight hundredths (54.78 m), that is, up to point "4";

Thence, southerly, along a bearing of 171°15'23" over a distance of four hundred and ninety-five metres and seventeen hundredths (495.17 m), that is, up to point "5";

Thence, westerly, along a bearing of 269°34'19" over a distance of three hundred and seventy-three metres and forty-one hundredths (373.41 m), that is, up to point "6";

Thence, southerly, along a bearing of 173°23'23" over a distance of five hundred and forty-eight metres and fifty-seven hundredths (548.57 m), to the northeastern apex of lot 2 929 108, that is, up to point "7";

Thence, westerly, following the northern limit of the said lot and of lot 2 929 110, to the eastern limit of lot 2 929 113, that is, up to point "8";

Thence, southerly, along a bearing of 177°21'04" over a distance of five hundred and seventy six metres and thirty-four hundredths (576.34 m), to the northern limit of lot 2 929 095, that is, up to point "9";

Thence, westerly, following the northern limit of lots 2 929 095 and 2 929 138, to the western right of way of chemin Huntington (lot 2 929 138), that is, up to point "10";

Thence, southerly, following the said right of way and the right of way of chemin d'Iron Hill (lots 2 929 138, 2 929 139, 3 379 012, 3 379 011, 3 379 010, 3 379 009, 3 379 001, 3 163 819 and 3 167 075) to the southern limit of lot 3 163 647, that is, up to point "11";

Thence, westerly, following the southern limit of lots 3 163 647 and 3 163 646, then along a bearing of 273°11'10" over a distance of eleven metres and ninety-four hundredths (11.94 m), to the eastern limit of chemin Rumsby, that is, up to point **"12**";

Thence, westerly, following the southern limit of lot 3 163 689, then along a bearing of 270°23'39" over a distance of seven hundred and sixtyone metres and eighty-two hundredths (761.82 m) to the eastern limit of lot 2 930 640, that is, up to point "13";

Thence, southerly, following the western limit of lots 4 437 806, 4 437 805, 4 437 804 and 2 930 625, to the boundary separating the towns of Bromont and Lac-Brome to the northern limit of lot 3 938 229, that is, up to point "14";

Thence, westerly, following the northern limit of lot 3 167 048, then along a bearing of 280°57'47" over a distance of seven metres (7.00 m), to point "15";

Thence, westerly, following the northern limit of lot 3 163 512, then along a bearing of 280°57'47" over a distance of one hundred and forty metres and twenty hundredths (140.20 m), to point "**16**";

Thence, westerly, following the northern limit of lots $5\,236\,349$, $5\,236\,350$, $5\,236\,348$, $4\,090\,006$, $4\,090\,005$, $5\,252\,129$, $5\,252\,128$ and $2\,929\,900$, to the natural high-water mark of Lac-Bromont, that is, up to point "17";

Thence, in a general westerly direction, following the southern natural high-water mark of Lac-Bromont, then the southern natural high-water mark of ruisseau Beaver Meadow (left bank), to the eastern right of way of route Pierre-Laporte (route 241) (lot 2 929 783), that is, up to point "18";

Thence, in a general northerly direction, following the said right of way (lots 2 929 783, 3 473 048, 2 929 805, 3 473 047, 3 473 057, 2 929 807, 3 473 056, 2 929 806, 2 929 801, 2 929 802, 2 929 855, 2 929 804, 2 929 812 and 2 929 814), to the northern limit of lot 2 929 814, that is, up to point "19";

Thence, in a general northerly and northeasterly direction, following the eastern and southeastern right of way of rue Shefford (route 241) (lots 2 929 815, 2 929 816, 2 929 810, 2 929 759, 2 929 758, 2 929 757, 2 929 761, 2 929 756, 2 930 049, 2 930 056, 2 930 050, 2 930 051, 2 591 985, 2 591 984, 2 591 983, 2 591 980 to 2 591 982, 2 591 978, 2 591 979 and 2 591 977), to return to the "STARTING POINT", number "1" in the attached plan.

The distances in the document are in metres (SI).

The bearings in the document are in reference to the SCOPQ system (zone 8) NAD 83.

The point coordinates are:

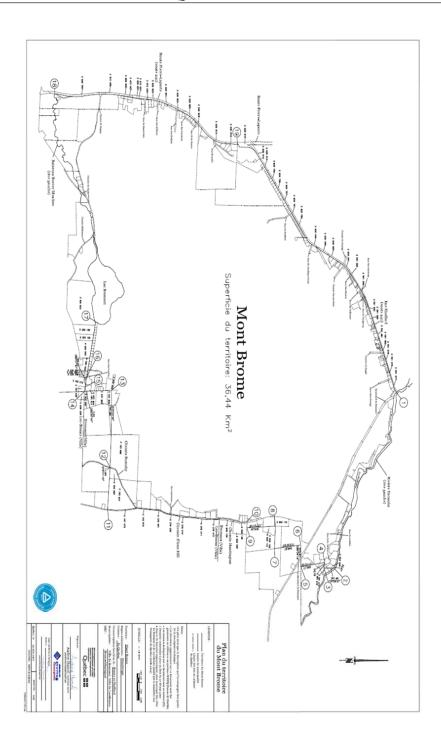
	SCOPQ coordinates	
Point number	Y	Х
1	5020382	371568
2	5019083	374568
3	5018882	374568
4	5018895	374477
5	5018406	374552
6	5018403	374179
7	5017858	374242
8	5017876	373858
9	5017286	373884
10	5017290	373780
11	5014401	373571

12	5014453	372853
13	5014482	371532
14	5013920	371553
15	5013935	371477
16	5013968	371307
17	5014153	370365
18	5013302	366463
19	5017090	367324

That description was prepared for the Gouvernement du Québec, represented by its Minister of Sustainable Development, the Environment and the Fight Against Climate Change.

The plan that accompanies the description is an integral part of this technical description.

MY MINUTES.	5, ON 29 JUNE 2017, UNDER NUMBER
FILE GBY10103603	
	Audrey HAMEL (2577)
	LAND SURVEYOR
CERTIFIED TRUE COPY	
ISSUED ON	
BY:	



PROVINCE OF QUÉBEC

MUNICIPALITY: CANTON DE SHEFFORD

REGIONAL COUNTY MUNICIPALITY: LA HAUTE-YAMASKA

TECHNICAL DESCRIPTION

TERRITORY OF MONT SHEFFORD

In reference to the municipal plan of Shefford published by the Ministère des Transports du Québec (August 2014) and to the plan of the cadastre of Québec of the registration division of Shefford (data extracted from Infolot on 27 February 2017), all the following territory:

Starting from the intersection of the eastern right of way of chemin Saxby Sud (lot 3 317 645), with the southern right of way of chemin Denison Est (route 112) (lot 3 317 508), that is, point "1" appearing on the plan attached to this description, being the "STARTING POINT";

Thence, in a general easterly direction, following the southern right of way of chemin Denison Est (route 112) (lots 3 317 508, 4 620 041, 4 620 039, 4 620 037, 4 620 035, 4 620 033, 3 317 618, 3 317 615, 3 317 612 and 3 317 609), then the right of way of chemin Robinson Ouest (route 112) (lots 3 317 609, 3 317 606, 4 573 994 and 3 317 599) to the western limit of lot 4 523 539, that is, up to point "2";

Thence, in a general southerly direction, following the said limit and the eastern limit of lot 2 596 079 to its southern apex then in the extension of the said limit, along a bearing of 199°10′59" over a distance of forty-three metres and sixty-three hundredths (43.63 m), then following the western limit of lot 4 523 537, that is, up to point "3";

Thence, in an easterly direction, then in a general southerly direction, following the southern and western limit of lot 4 523 537 to its southwestern apex, then along a bearing of 164°35'47" over a distance of four hundred and eight metres and ninety hundredths (408.90 m), to the northeastern apex of lot 2 595 680, then following the eastern limit of the said lot and of lots 3 411 700 and 2 595 704 to the northern right of way of Route 241 (lot 3 317 897), that is, up to point "4";

Thence, westerly, following the said right of way (lot 3 317 897), then in a general southwesterly direction (lots 3 317 498, 3 317 910 and 3 317 908) to the northern right of way of chemin Jolley (lot 3 317 907), that is, up to point "5";

Thence, in a general northwesterly direction, following the northeastern and eastern right of way of the said road (lots 3 317 907, 3 317 921 and 3 317 808) to the southern right of way of chemin du Mont-Shefford (lot 3 398 222), then along a bearing of 343°10'28" over a distance of sixteen metres and fifty-one hundredths (16.51 m), then following the northeastern right of way of chemin Jolley (lots 3 398 222 and 3 317 500) to the eastern right of way of chemin Saxby Sud (lot 3 317 893), then along a bearing of 301°55'30" over a distance of thirteen metres and eighty hundredths (13.80 m) to the northeastern apex of lot 2 593 394 situated along the western right of way of that road, that is, up to point "6";

Thence, westerly, following the northern limit of the said lot and of lot 2 593 392, to its northwestern apex, that is, up to point "7";

Thence, northerly, along a bearing of 2°39'05" over a distance of one thousand one hundred and forty metres and twenty-two hundredths (1140.22 m) to the southern limit of lot 2 596 191, that is, up to point "8";

Thence, northerly, along a bearing of 0°18'47" over a distance of fiftynine metres and sixty hundredths (59.60 m), then following the eastern limit of lots 2 596 186 and 2 596 193, then along a bearing of 357°19'42" over a distance of seven hundred and seventy-six metres and sixty-four hundredths (776.64 m), to the northern limit of lot 2 594 349, that is, up to point "9";

Thence, easterly, following the northern limit of the said lot and of lots 2 594 348, 3 594 347, 2 594 346, 2 594 345, 2 594 344, 3 318 210, 2 594 369 and 2 594 368 to the western right of way of rue Paquette (lot 3 318 072), then along a bearing of 97°24'49" over a distance of eighteen metres and seventy hundredths (18.70 m) to the eastern right of way of the said street, then following the northern limit of lots 2 596 153, 5 332 622 and 5 332 621 to the northwestern right of way of chemin Saxby Sud (lot 3 317 645), then along a bearing of 97°36'16" over a distance of twelve metres and seventy-nine hundredths (12.79 m), to the southeastern right of way of the said road, that is, up to point "10";

Thence, in a general northeasterly direction, following the said right of way (lot 3 317 645) to return to the "STARTING POINT" identified by number "1" in the attached plan.

The distances in the document are in metres (SI).

The point coordinates are:

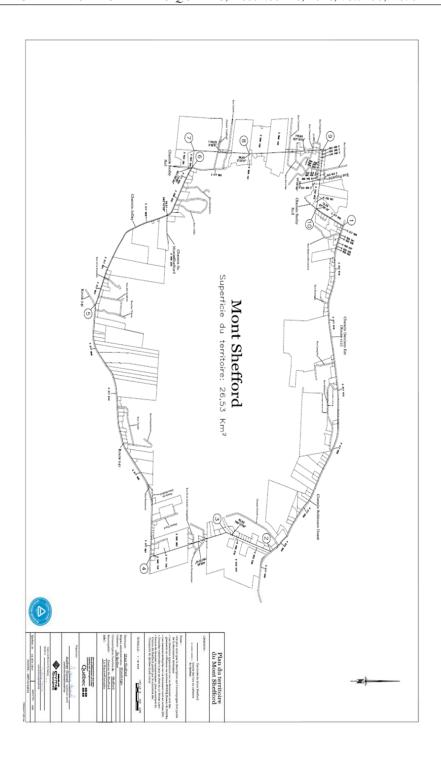
	SCOPQ coordinates	
Point number	Y	Х
1	5027188	372605
2	5025699	378078
3	5024774	377756
4	5023218	378166
5	5022076	373921
6	5024077	371617
7	5024116	371325
8	5025255	371378
9	5026782	371316
10	5026648	372321

The bearings in the document are in reference to the SCOPQ system (zone 8) NAD 83.

That description was prepared for the Gouvernement du Québec, represented by its Minister of Sustainable Development, the Environment and the Fight Against Climate Change.

BY:

The plan that accompartechnical description.	nies the c	description	is an	integral	part	of	this
PREPARED AT QUÉBEC MY MINUTES.	C, ON 29 J	JUNE 2017	, UNDI	ER NUMI	BER 2	254	OF
FILE GBY10103603							
	Audrey I	HAMEL (25	577)				
	LAND SU	URVEYOR					
CERTIFIED TRUE COPY ISSUED ON							



Regulation to amend the Clean Air Regulation

Environment Quality Act (chapter Q-2, s. 95.1)

- **1.** The Clean Air Regulation (chapter Q-2, r. 4.1) is amended by adding the following paragraph at the end of the first paragraph of section 10:
- "(15) crushing, drying or sieving of surface mineral substances or aggregate from the operation of a quarry or sand pit governed by the Regulation respecting pits and quarries (insert the reference to the Compilation of Québec Laws and Regulations) but carried out outside that quarry or sand pit, except crushing, drying or sieving carried out in a cement plant."
- **2.** This Regulation comes into force on the fifteenth day following the date of its publication in the *Gazette* officielle du Québec.

Regulation to amend the Regulation respecting the burial of contaminated soils

Environment Quality Act (chapter Q-2, ss. 70 and 95.1)

- **1.** The Regulation respecting the burial of contaminated soils (chapter Q-2, r. 18) is amended in section 1 by adding "or to the reclamation and restoration of a quarry done in accordance with the Regulation respecting pits and quarries (*insert the reference to the CQLR*)" at the end of the second paragraph.
- **2.** This Regulation comes into force on the fifteenth day following the date of its publication in the *Gazette* officielle du Québec.

Regulation to amend the Regulation respecting contaminated soil storage and contaminated soil transfer stations

Environment Quality Act (chapter Q-2, ss. 31.69 and 95.1)

- **1.** The Regulation respecting contaminated soil storage and contaminated soil transfer stations (chapter Q-2, r. 46) is amended in section 4 by adding the following at the end of the third paragraph: "It does not apply either to soils extracted from land containing contaminants naturally present or originating from human activity in a concentration lower than or equal to the limit values in Schedule I to the Land Protection and Rehabilitation Regulation (chapter Q-2, r. 37) and used for the reclamation and restoration of a quarry in accordance with the Regulation respecting pits and quarries (*insert the reference to the CQLR*)."
- **2.** This Regulation comes into force on the fifteenth day following the date of its publication in the *Gazette* officielle du Québec.

103785

 $\label{eq:local_local_local} Index $$Abreviations: A:$ Abrogated, $N:$ New, $M:$ Modified$

	Page	Comments
Burial of contaminated soils	5337	Draft
Clean air (Environment Quality Act, chapter Q-2)	5337	Draft
Conservation and development of wildlife, An Act respecting the — Scale of fees and duties related to the development of wildlife (chapter C-61.1)	5337	Draft
Contaminated soil storage and contaminated soil transfer stations (Environment Quality Act, chapter Q-2)	5337	Draft
Environment Quality Act — Burial of contaminated soils (chapter Q-2)	5337	Draft
Environment Quality Act — Clean air (chapter Q-2)	5337	Draft
Environment Quality Act — Contaminated soil storage and contaminated soil transfer stations	5337	Draft
Environment Quality Act — Sand pits and quarries (chapter Q-2)	5337	Draft
Government and Public Employees Retirement Plan, An Act respecting the — Sûreté du Québec — Partition and assignment of benefits accrued under the Régime de retraite des membres	5331	M
Implementation of recommendations of the pension committee of certain public sector pension plans and amending various legislative provisions, An Act respecting the — Coming into force of certain provisions of the Act (2018, chapter 4)	5329	
Pension Plan of Elected Municipal Officers — Partition and assignment of benefits accrued	5333	M
Pension Plan of Elected Municipal Officers, An Act respecting the — Pension Plan of Elected Municipal Officers — Partition and assignment of benefits accrued	5333	M
Pharmacy Act — Sale of medications — Terms and conditions (chapter P-10)	5335	M
Sale of medications — Terms and conditions (Pharmacy Act, chapter P-10)	5335	M
Sand pits and quarries (Environment Quality Act, chapter Q-2)	5337	Draft
Scale of fees and duties related to the development of wildlife (An Act respecting the conservation and development of wildlife, chapter C-61.1)	5337	Draft

Sûreté du Québec — Partition and assignment of benefits accrued under the Régime de retraite des membres	5331	M
Youth Protection Act and other provisions, An Act to amend the — Coming into force of certain provisions of the Act	5329	